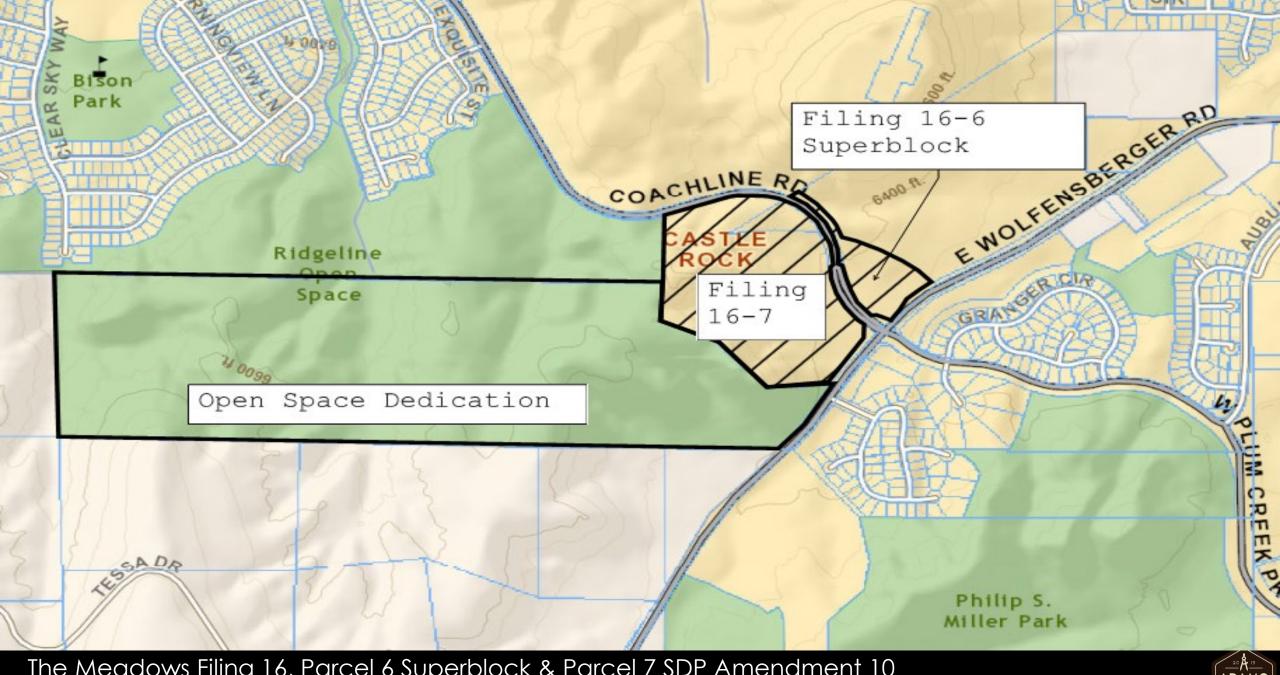


The Meadows Filing 16, Parcel 6 Superblock & Parcel 7 SDP Amendment 10 Town Council Hearing – September 3, 2019





The Meadows Filing 16, Parcel 6 Superblock & Parcel 7 SDP Amendment 10 Project Location





Project Details

- Zoned for Residential, Single Family (R-SF)
- Existing site plan was approved with Preliminary Plat and Final PD Site Plan for Filing 16 (Rec. #2004065186).
- SDP Amendment proposes 57 lots for single family detached residential dwelling units.
 - 12 Lots in Filing 16, Parcel 6 Superblock
 - 45 Lots in Filing 16, Parcel 7
 - 30 Lots were previously approved in Meadows Filing 16 Preliminary Plat and Final PD Site Plan
 - SDP Amendment would increase entitled units to 1,425, which is still 42 units less than total allowable units of 1,467.



Approved Final PD Site Plan for Meadows Filing 16, Parcel 7

Comparison of Lot Boundaries Between Approved and Proposed Plans





Project Details

- Architecture must Comply with The Meadows Design Rules, Regulations, and Restrictions.
- Maximum allowable building height is 35 feet.
- Sidewalks adjacent to development parcels will be completed as part of project.
- CRDC currently processing plans for remainder of sidewalk between Parcels 6 & 7 and existing sidewalk closer to Meadows Parkway.
- Private Open Space Dedication = 28.9 AC
- CRDC currently processing plat (PL19-0009)
 associated with SDP Amendment. This plat will
 dedicate 134.4 acres of public open space to
 Town of Castle Rock.



The Meadows Filing No. 16, Parcel 6 & 7 Plat

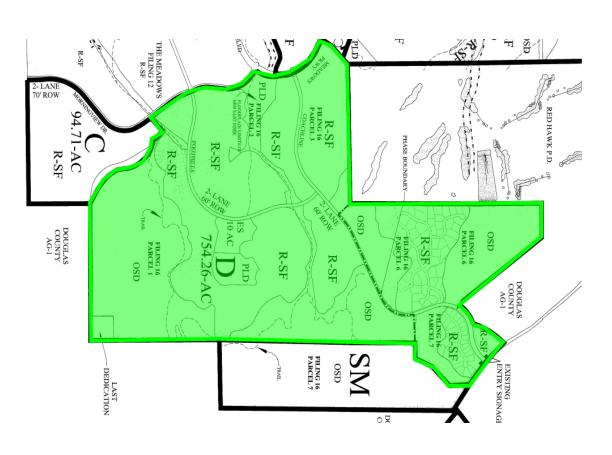
TOWN OF CASTLE ROCK, COUNTY OF DOUGLAS, STATE OF COLORADO



QUESTIONS?



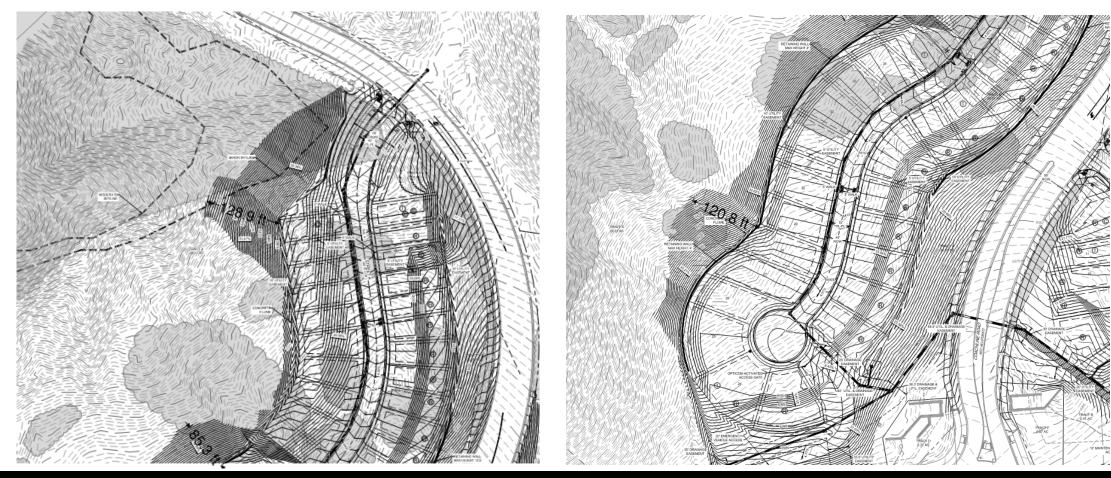
Meadows Neighborhood D (Filing 16)



- Both parcels are part of Neighborhood D as identified in Meadows PD Zoning
- Allowable Units = 1,467
- Platted Units = 1,309
- Unplatted Units from PD Site Plan = 89
- Entitled Units = 1,398
- Remaining Units = 69
- Preliminary Plat and Final PD Site Plan for Filing 16 recorded in 2004 (Rec. #2004065186)

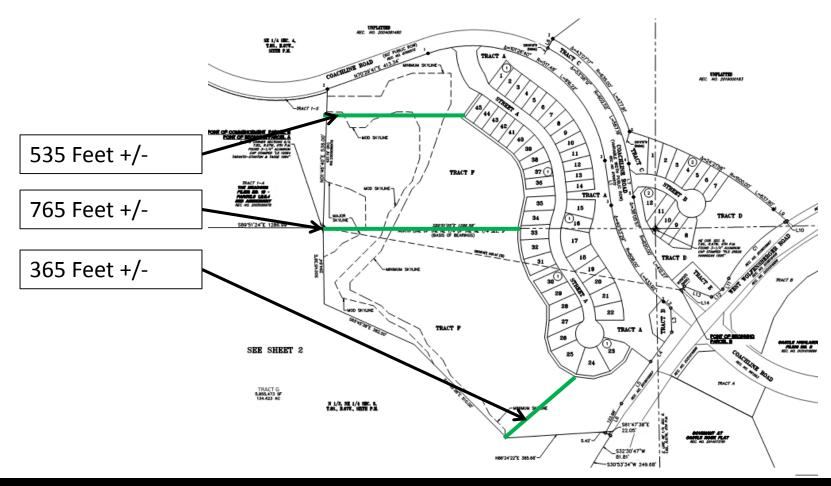


Grading Limits





Open Space Tract Depth





Filing 16 Final PD Site Plan Parcel Data

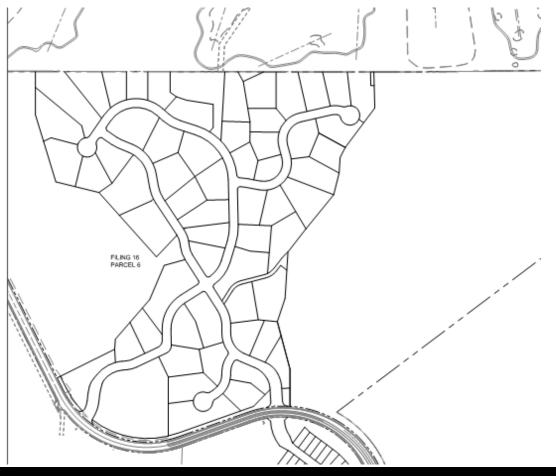
SITE DATA PARCEL 6 - 144.985 AC

1. NUMBER OF DU / LOTS 77 SF DU / 59 LOTS + 1 SUPER LOT 2. LOT AREA 45.557AC = 31.42% RIGHT OF WAY AREA 7.728AC = 5.33%4. PRIVATE OPEN SPACE AREA 3.977AC = 2.74%5. PUBLIC OPEN SPACE AREA 83.359AC (83.023 REQ) = 57.49% PUBLIC LAND DEDICATION AREA 4.364AC (0.00 REQ) = 3.00%SINGLE FAMILY EQUIVALENT UNITS(SFE) 79 INCLUDING IRRIGATION MINIMUM LOT AREA 16,504 SQFT 9. MAXIMUM LOT AREA 98,660 SQFT 10. AVERAGE LOT AREA

34,519 SQFT

SITE DATA PARCEL 7 - 168.135 AC

 NUMBER OF DU / LOTS 30 SF DU / 30 LOTS 12.747AC = 7.58% LOT AREA RIGHT OF WAY AREA 1.742AC = 1.04%4. PRIVATE OPEN SPACE AREA 0.000AC = 0.00%PUBLIC OPEN SPACE AREA 153.646AC (152.265 REQ) = 91.38% 6. PUBLIC LAND DEDICATION AREA 0.000AC (0.00 REQ) = 0.00%SINGLE FAMILY EQUIVALENT UNITS(SFE) 35 INCLUDING IRRIGATION MINIMUM LOT AREA 10.726 SQFT 9. MAXIMUM LOT AREA 27,827 SQFT AVERAGE LOT AREA 118,513 SQFT





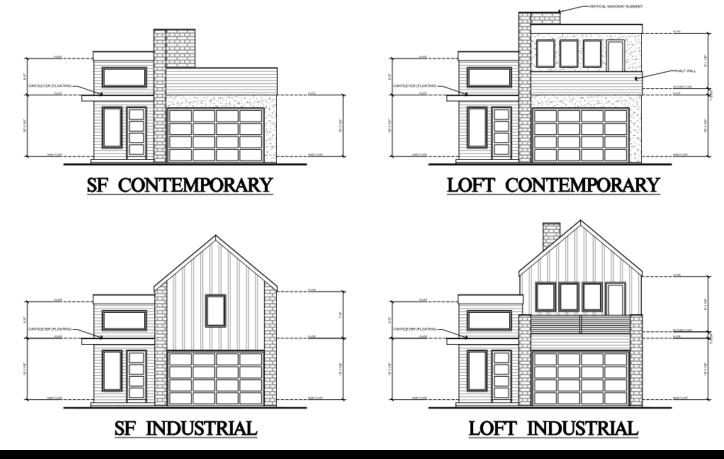
Conceptual Architectural Renderings








Conceptual Architectural Renderings





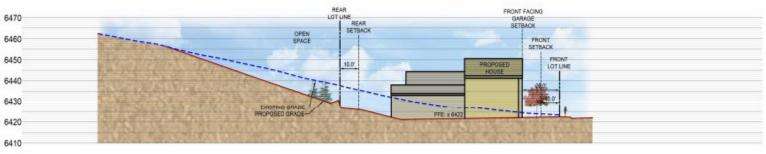
Conceptual Cross Sections





SECTION B-B SCALE 1"=20' OF ALL FOUR CORNERS OF THE HOUSE

""HILLSIDE FINISHED FLOOR ELEVATION (FFE) BASED ON OVERLOT GRADI



SECTION E-E SCALE 1"=20" "MAX BUILDING HEIGHT IS 35", BASED ON THE AVERAGE HEIGHT OF ALL FOUR CORNERS OF THE HOUSE.

""HILLSIDE FINISHED FLOOR ELEVATION (FFE) BASED ON OVERLOT GRADING.



