

Downtown Mobility Master Plan

Castle Rock



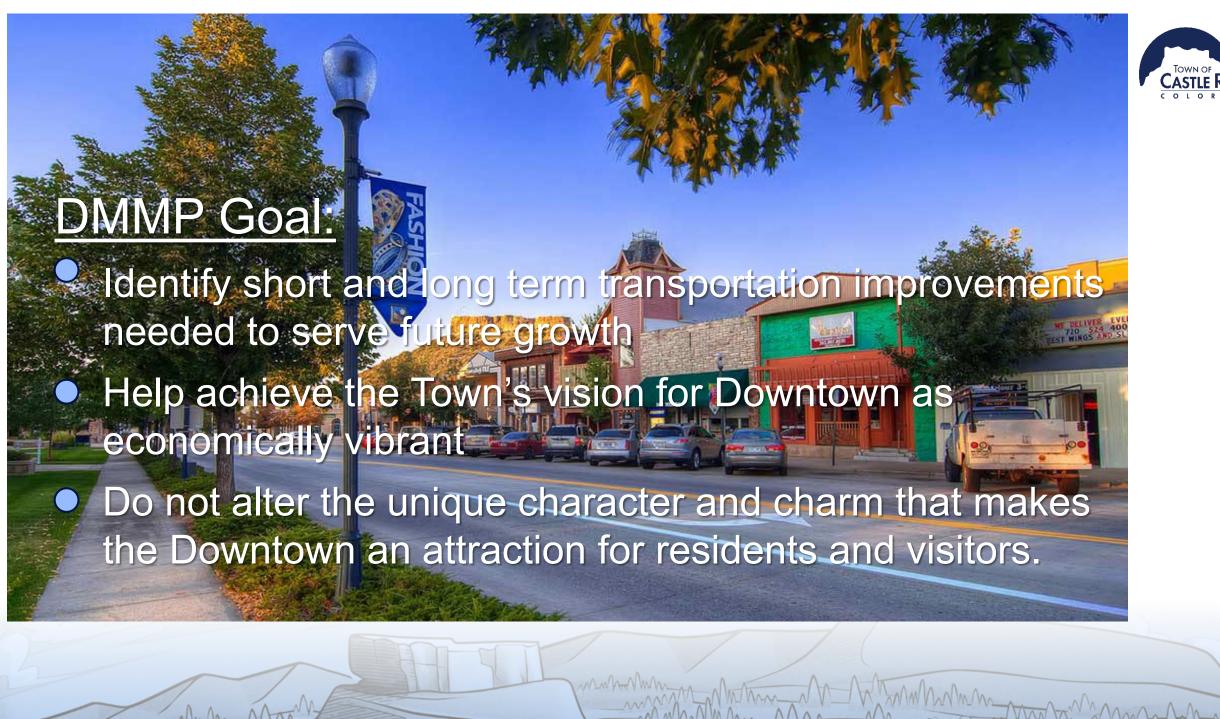
Purpose for Tonight's Meeting

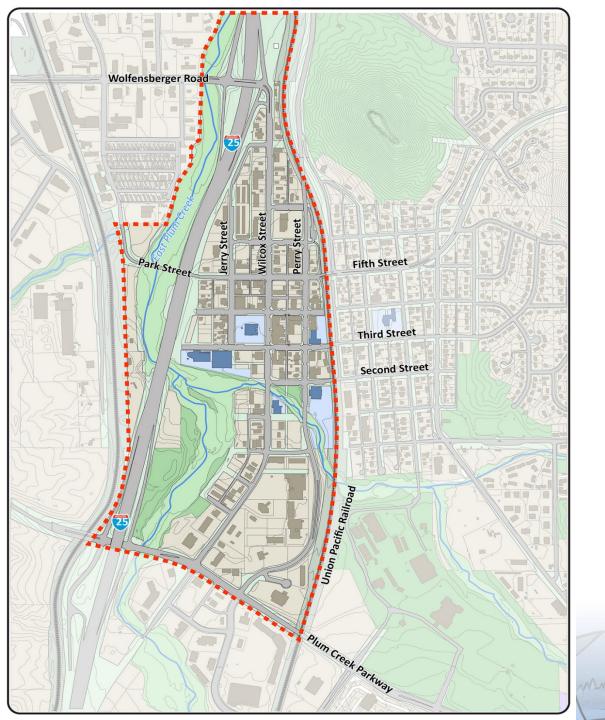
► Approve the DMMP













Project Study Area







Outreach Efforts & Meetings

- Project web page on Castle Rock website
- Social media campaign
- Direct emails to interested residents and businesses
- ▶ 2 public workshops
- ► Numerous stakeholder, outside agency, and department meetings
- ▶ Meetings with the EDC, Developer Roundtable Committee, Chamber of Commerce
- ► Multi-agency outreach and coordination
- ▶ 2 study sessions with the Planning and Public Works Commissions
- ▶ Discussions with the Downtown Design Review Board, Douglas County Transit Solution Committee
- 2 presentations to the DDA / DMA

Priority Issues



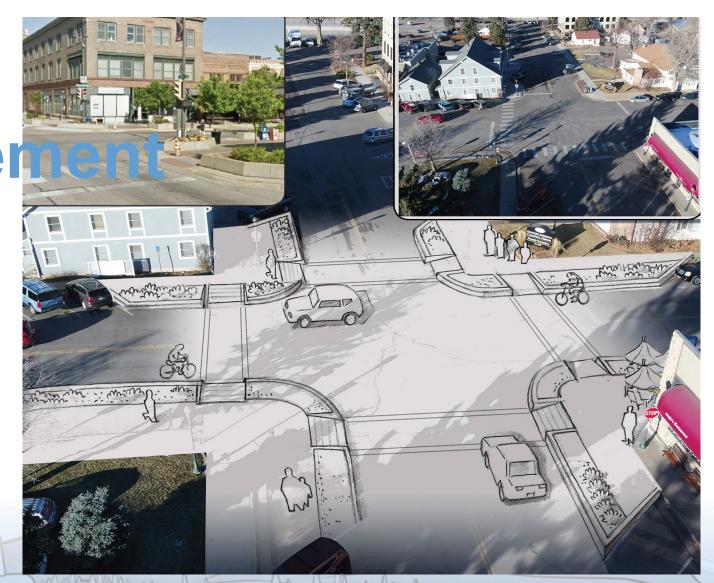
- Bike/Ped Safety
- Enhanced Pedestrian Crossings
- Event Traffic Management
- Traffic Operations (Wilcox and Wolfesnberger)
- Enhanced Streetscapes
- Connectivity of Trails
- Ped connections across railroad

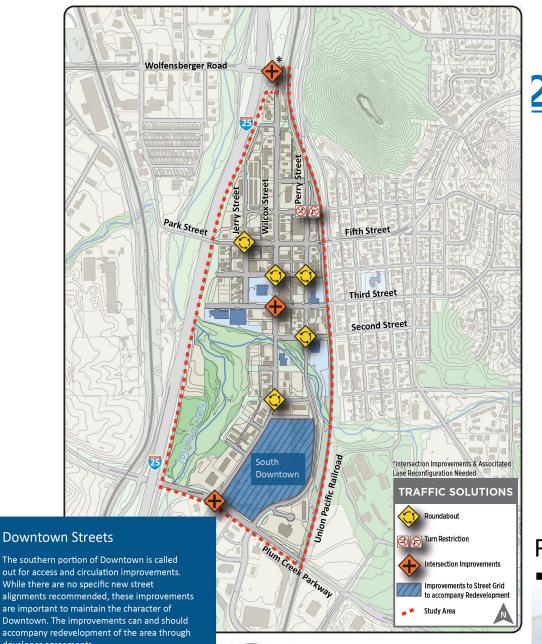
- Poor sight lines at intersections
- Downtown-Specific Standards
- Parking Management
- Positioning for Transit (Bustang)
- Vehicle speeds (traffic calming)
- Neighborhood Impacts
- Maintenance Considerations
- Gateways



Mobility Improve

Projects





2040 Recommended Improvements

Improve circulation, cross access and bike/ped connectivity in south Downtown

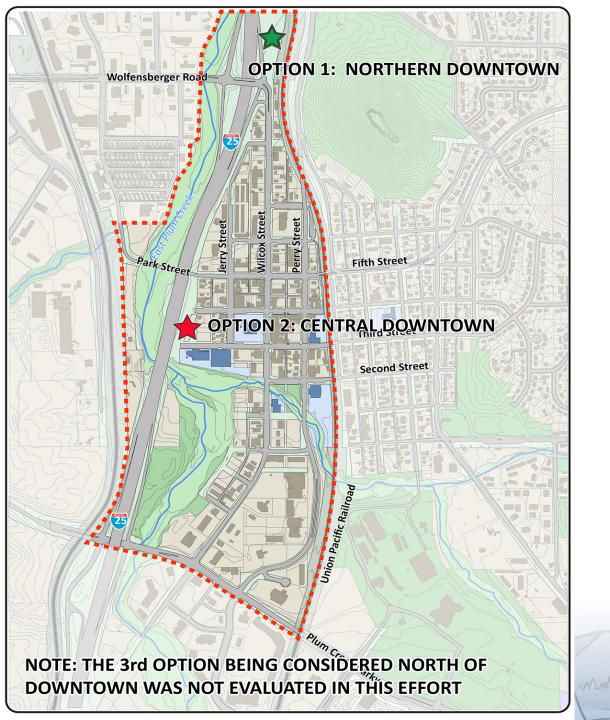


Through Movement and Left Turn Restrictions (6th & Perry)



Policy Changes:

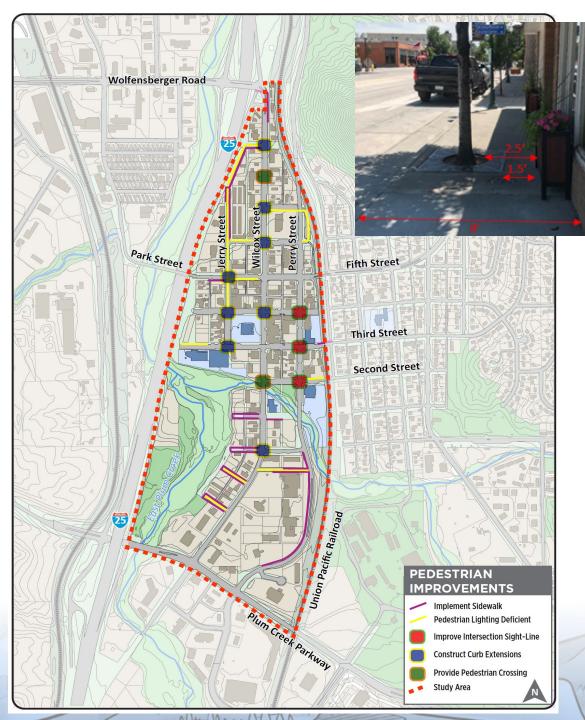
Amend LOS policy to a min. LOS E for Downtown







Alternative Bustang Station Assessment



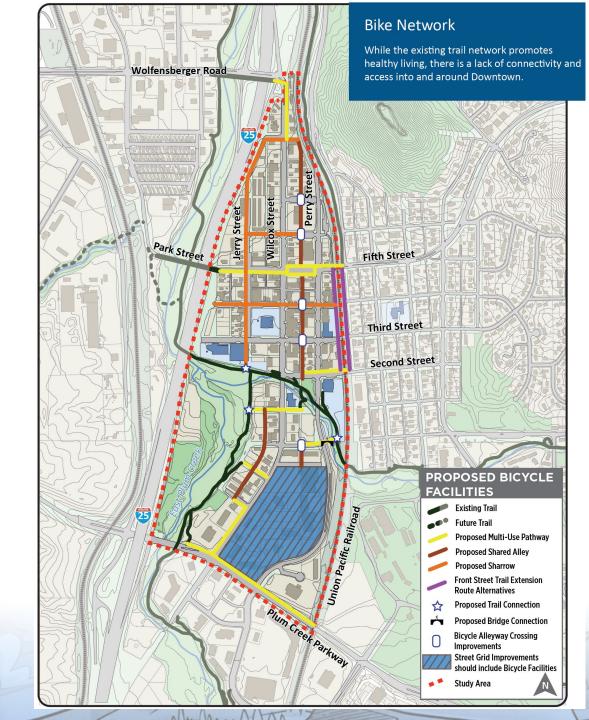


Pedestrian Improvements

Curb Extensions
Improve Lighting Levels
Improve Street/RR Crossings
Construct Missing Sidewalks
Minimum 6-foot Walkway

Policy Changes:

- Provide one HC parking space per block
- Establish minimum lighting standards for Downtown
- Create Streetscape and Sidewalk Design Manual





Bicycle Improvements

Shared Use Streets

Add Trail Access Points


Proposed Trails

Add Bike Parking Throughout


Activate Shared Alleys

Activate Shared Alley Ways









Fort Collins

Castle Rock

Longmont

Implementation Questions:

How should drainage, utilities, & trash be handled in alley?

What should pavement be?

What should other amenities include?

Follow up with a Alley Master Plan?

Conceptual Shared Alley Layout

Existing Alley









TDM & Mobility Trends

Shared Mobility (e.g. bike share)

Ridehailing services (e.g. Lyft, Uber...)

Automated/Connected vehicles

Expand event shuttle services

Develop curbside management plan









Implementation: Based on priorities and available funding



Historic District

> Policies

 Coordination between Town Staff, stakeholders, and public outreach (No cost, with important benefits, such as LOS, sidewalk widths, or lighting standards)

Studies / Plans

- Town Staff / Consultant (low to medium cost [\$20,000-\$200,000], such as Alley Master Plan, Wayfinding Study, Sidewalk & Streetscape Manual -)
- Potential funding: Town, partnerships, grants, or improvement districts
- > Capital Investments (Unconstrained)
 - Improvement projects to address current or future mobility needs (up to \$1.9 million, such as roundabouts, sidewalks, shared alleys)
 - Potential funding: Town, partnerships, grants, improvements districts, or redevelopment

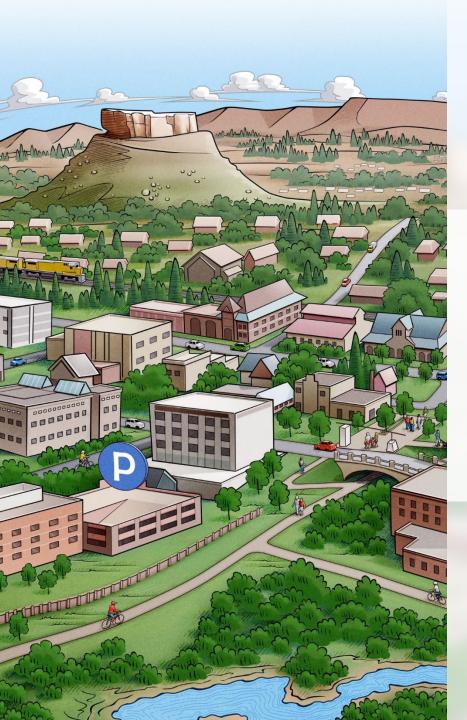




Town Staff recommends Town Council adopt the Downtown Mobility Master Plan.

Proposed Motion

► "I move that the Town Council approve the Resolution approving the Downtown Mobility Master Plan."



Thank You

Castle Rock











Fort Collins