

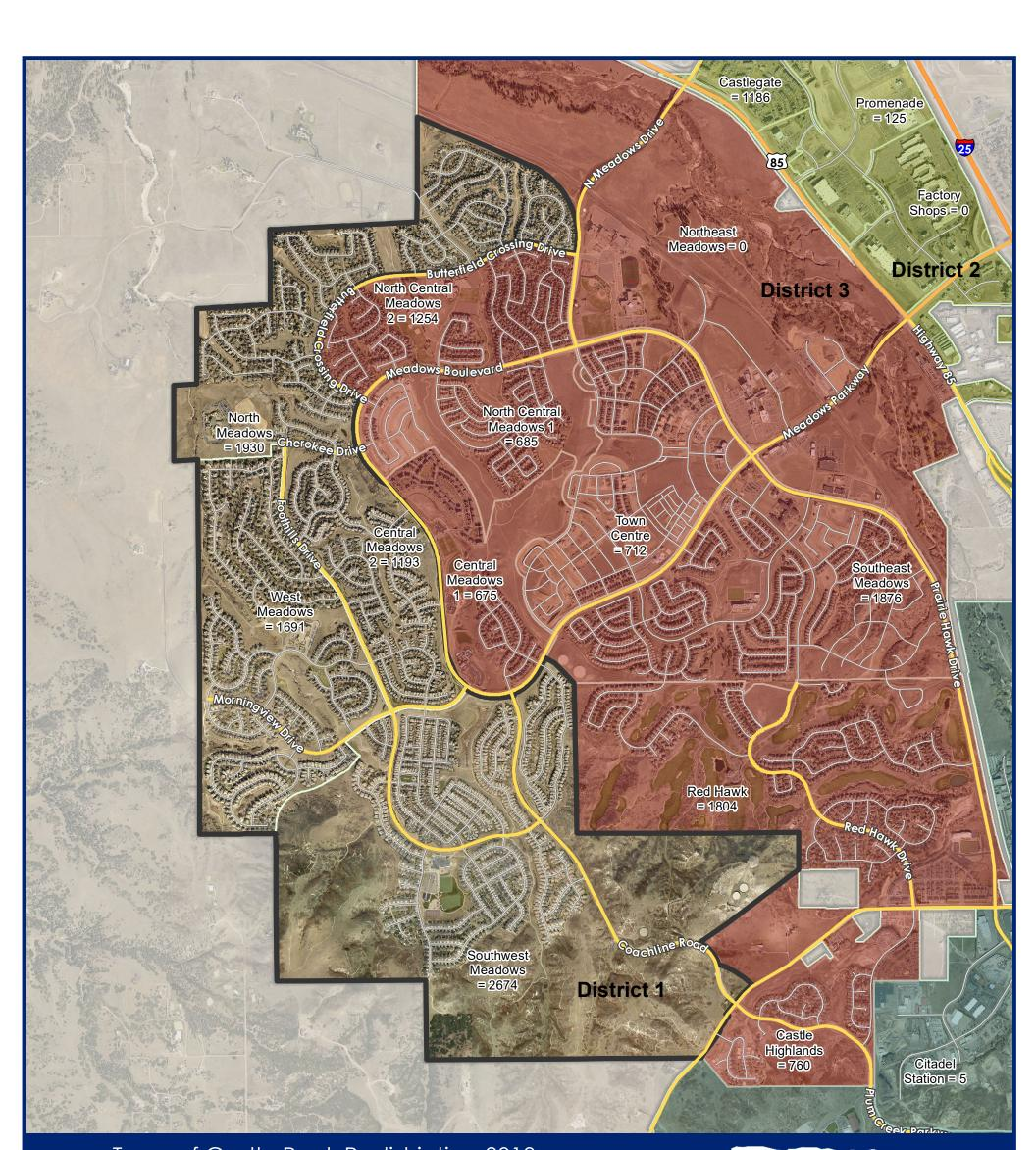
Total Voter Count = 45,528 Evenly Divided by 6 Districts = 7,588 per District

#### Scenario 2A






Niles Disclaimer: The data presented not been compiled from various sources, each of which introduces varying degrees of inoccuracies or incon-sistencies. Such discrepancies in oldar are inherent and in supplying this product to the public the forw of Castle Rock assumes no liability of its use or accuracy. For questions or comments regarding omissions, correct lans, or updates please wild Rogox.com/directory for contact information Copyright 2018. Town of Castle Rock Coordinate System: SPCS Colorado Central (5002) Projection: Lambet Conformal Conic Datam. North American 1983 Units: Foot US Creation Date: 5/31/2018



Total Voter Count = 45,528 Evenly Divided by 6 Districts = 7,588 per District

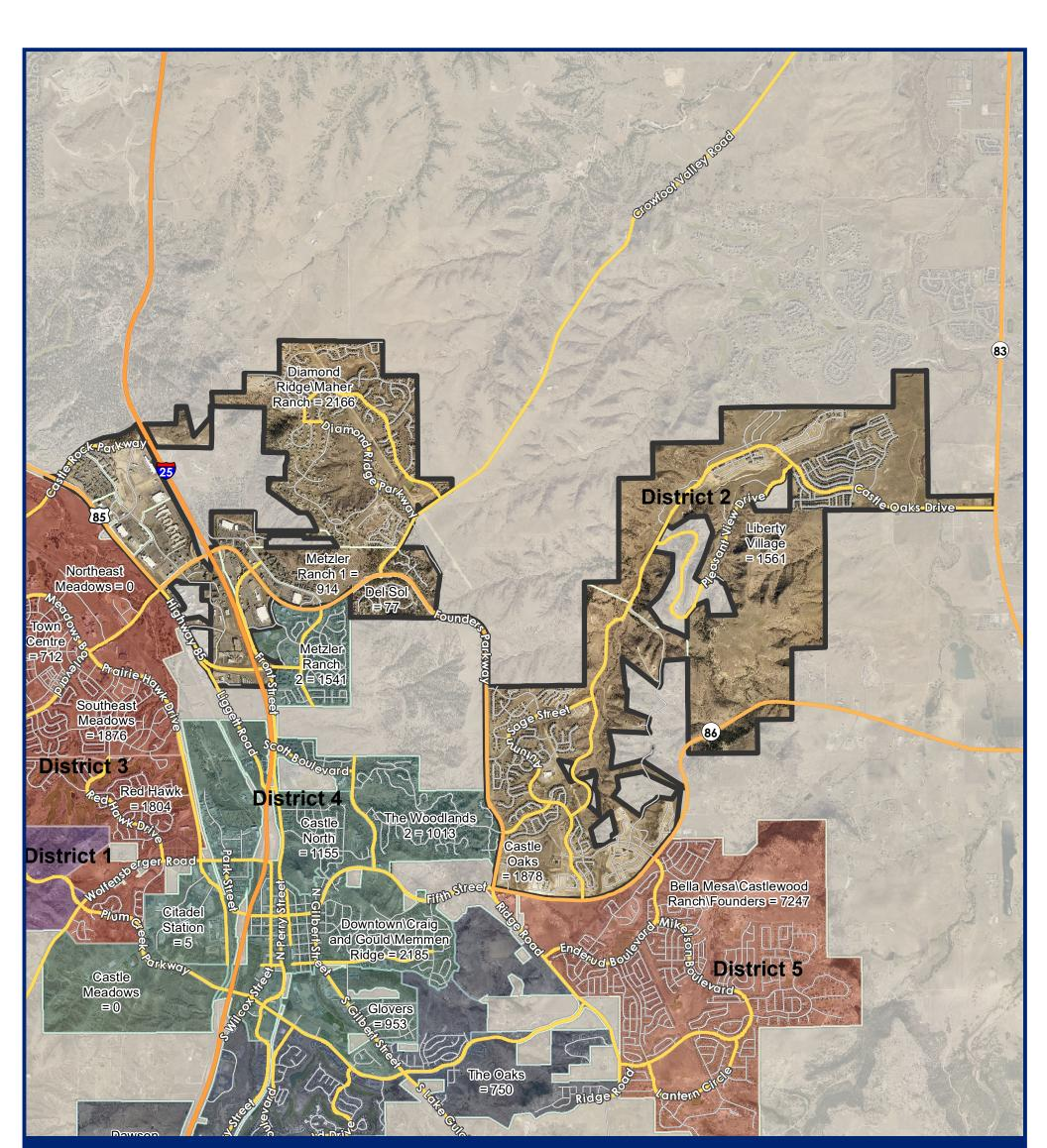
## Scenario 2A - District 1








Miles Discloimer: The data presented to a been compiled from various sources each of which introduces varying degrees of inaccuracies or inacon-sistencies. Such discrepancies in data are inherent and in supplying this product to the public the forw of Castle Rock assumes no liability of at use or accuracy. For questions or commens frequenting omissions, correc lons, or updates please will CRgov.com/directory for contact informatio Copyright 2018. Town of Castle Rock Coordinate System: SPCS Colorada Central (502) Projection: Lambet Conferental Conic Datam. North American 1983 Units: Foot US Creation Date: 5/31/2018



Total Voter Count = 45,528 Evenly Divided by 6 Districts = 7,588 per District

#### Scenario 2A - District 2

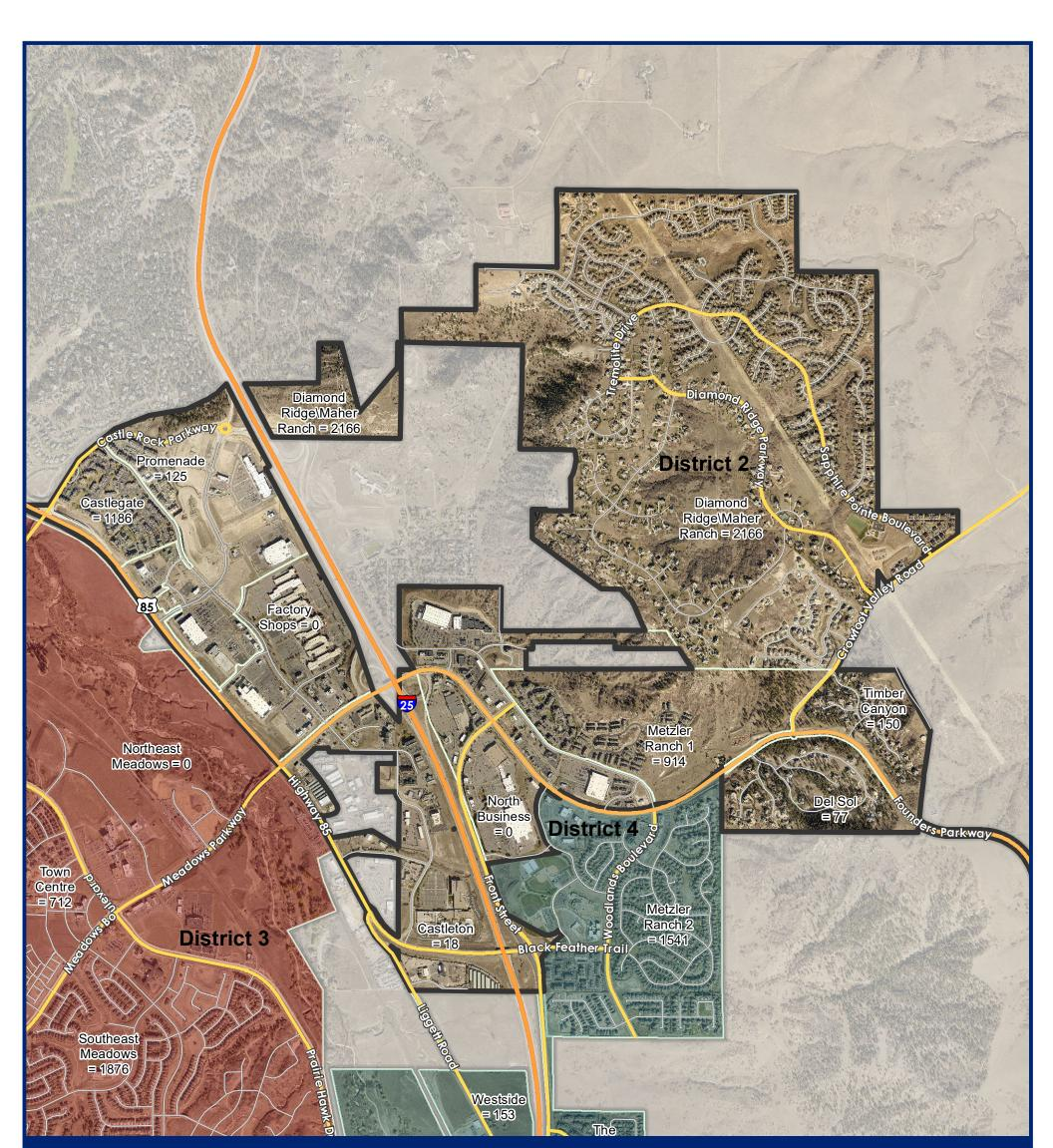






Disclaimer: The data presented has been compiled from various sources, each of which introduces varying degrees of inaccuracies or inconsistencies. Such discrepancies in data are inherent and in supplying this roduct to the public the Town of Castle Rock same on lobality for its use or accuracy. For questions or comments regarding omissions, correction, or updates please wish CRopour.com/directory for contact information. Copyright 2018, Town of Castle Rock


Coordinate System: SPCS Colorado Central (0502) Projection: Lambert Conformal Conic Datum: North American 1983 Units: Foot US Creation Date: 5/31/2018



Total Voter Count = 45,528 Evenly Divided by 6 Districts = 7,588 per District

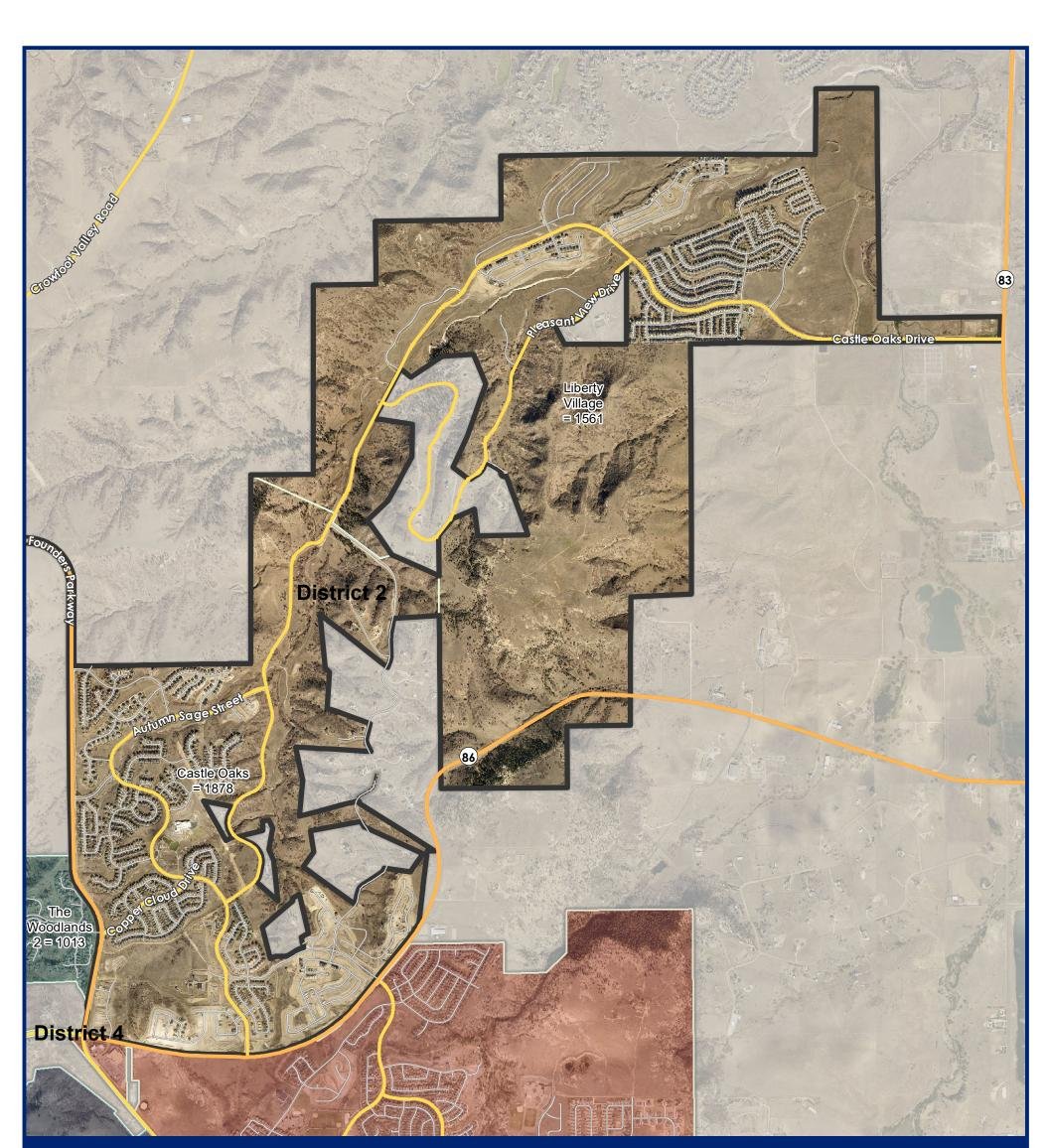


## Scenario 2A - District 2 - Section 1



Miles


Niles Disclaimer: The data presented has been compiled from various sources each di which introduces varying degrees of inaccuracies or incon-sistencies. Such discrepancies in data are inherent and in supplying this product to the public the Town of Castle Rock assumes no liability for this use or accuracy. For questions or comments regarding omissions, correc lons, or updates pieces will CRgov.com/directory for contact informatio Copyright 2018. Town of Castle Rock Coordinate System: SPCS Colorado Central (502) Projection: Cambet Conference Datum: North American 1983 Units: Fool US Creation Date: 5/31/2018



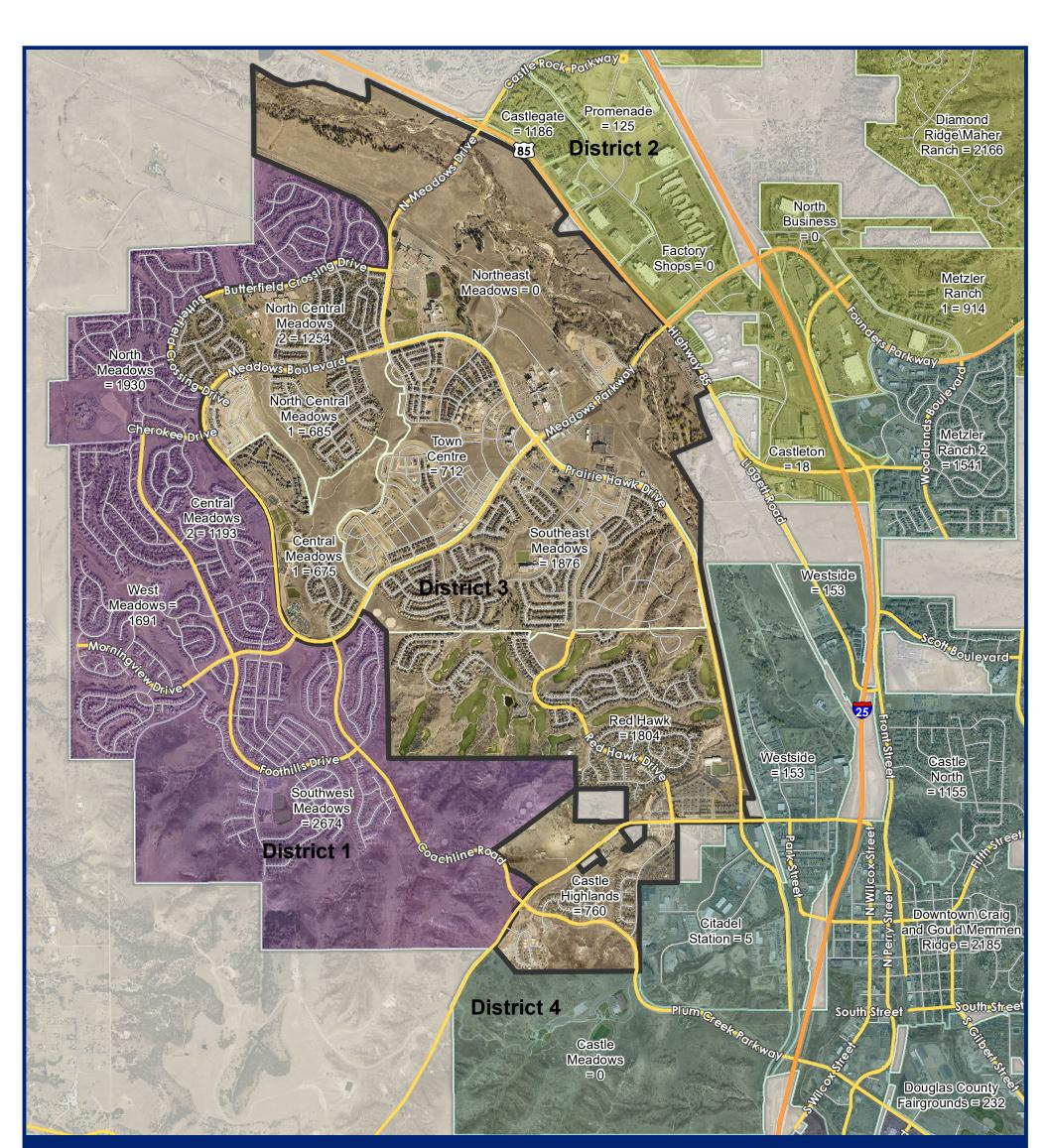
Total Voter Count = 45,528 Evenly Divided by 6 Districts = 7,588 per District

# CASTLE ROCK

# Scenario 2A - District 2 - Section 2




Miles Discloimer: The data presented not been compiled from various sources, each of which introduces varying degrees of inoccuracies or incon-sistencies. Such discrepancies in oldar are inherent and in supplying this product to the public the forw of Castle Rock assumes no liability of its use or accuracy. For questions or comments regarding omissions, correct lons, or updates please wild Rogox.com/directory for contact information Copyright 2018. Town of Castle Rock Coordinate System: SPCS Colorado Central (5002) Projection: Lambet Conformal Conic Datam. North American 1983 Units: Foot US Creation Date: 5/31/2018



Total Voter Count = 45,528 Evenly Divided by 6 Districts = 7,588 per District

#### Scenario 2A - District 3

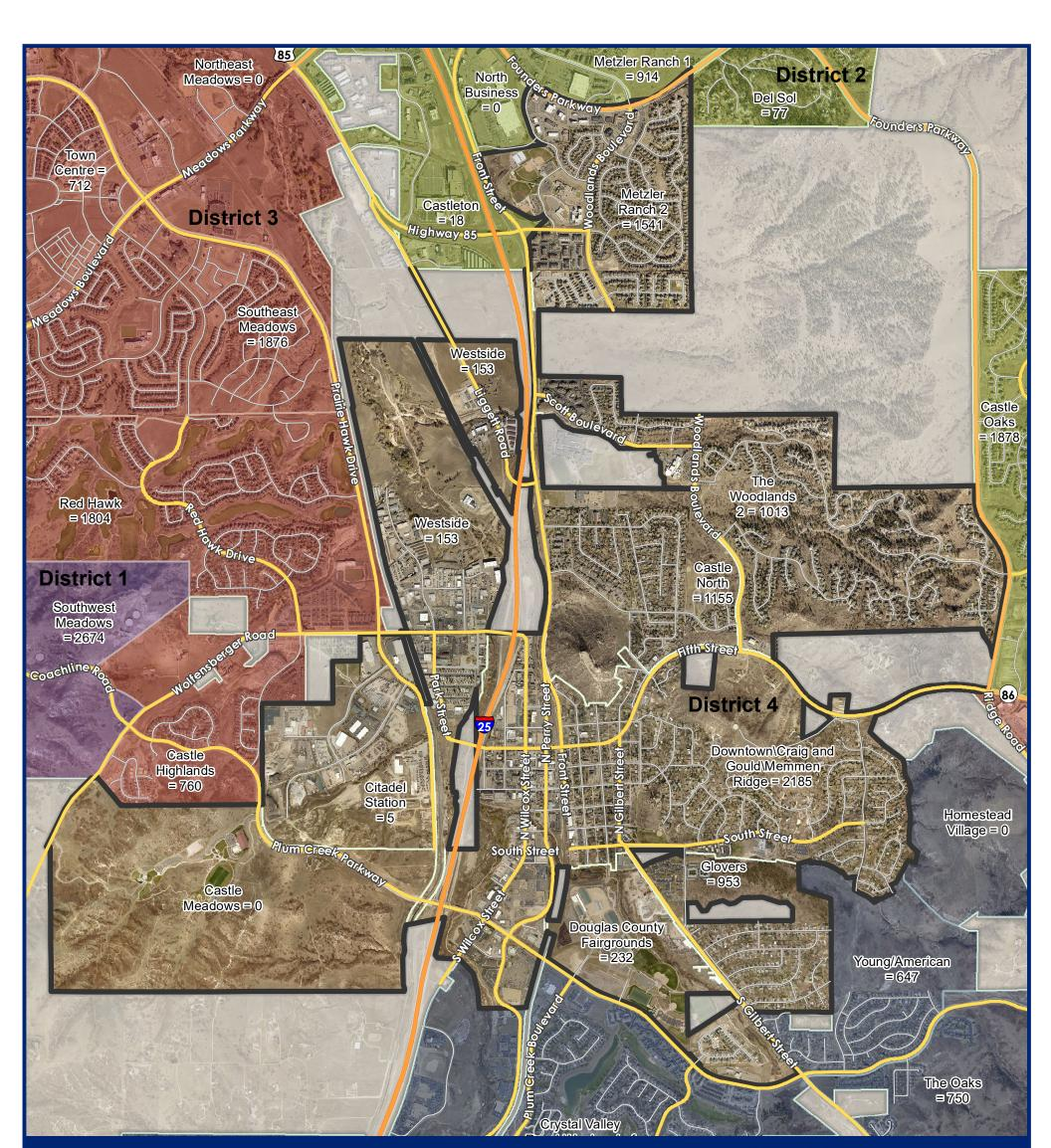






Disclaimer: The data presented has been compiled from various sources, each of which introduces varying degrees of naccuracies or inconsistencies. Such discrepancies in data are inherent and in supplying this product to the public the fown of Castle Rock assumes no liabity for its er or accuracy. For questions or comments regrading amissions, correction, or updates piecas valu. CRgarv.com/directory for contact intermation. Copyright 2015, town of Castle Rock

Coordinate System: SPCS Colorada Central (0502) Projection: Lambert Conformal Conic Datum: North American 1983 Units: Foot US Creation Date: 5/31/2018



Total Voter Count = 45,528 Evenly Divided by 6 Districts = 7,588 per District

#### Scenario 2A - District 4

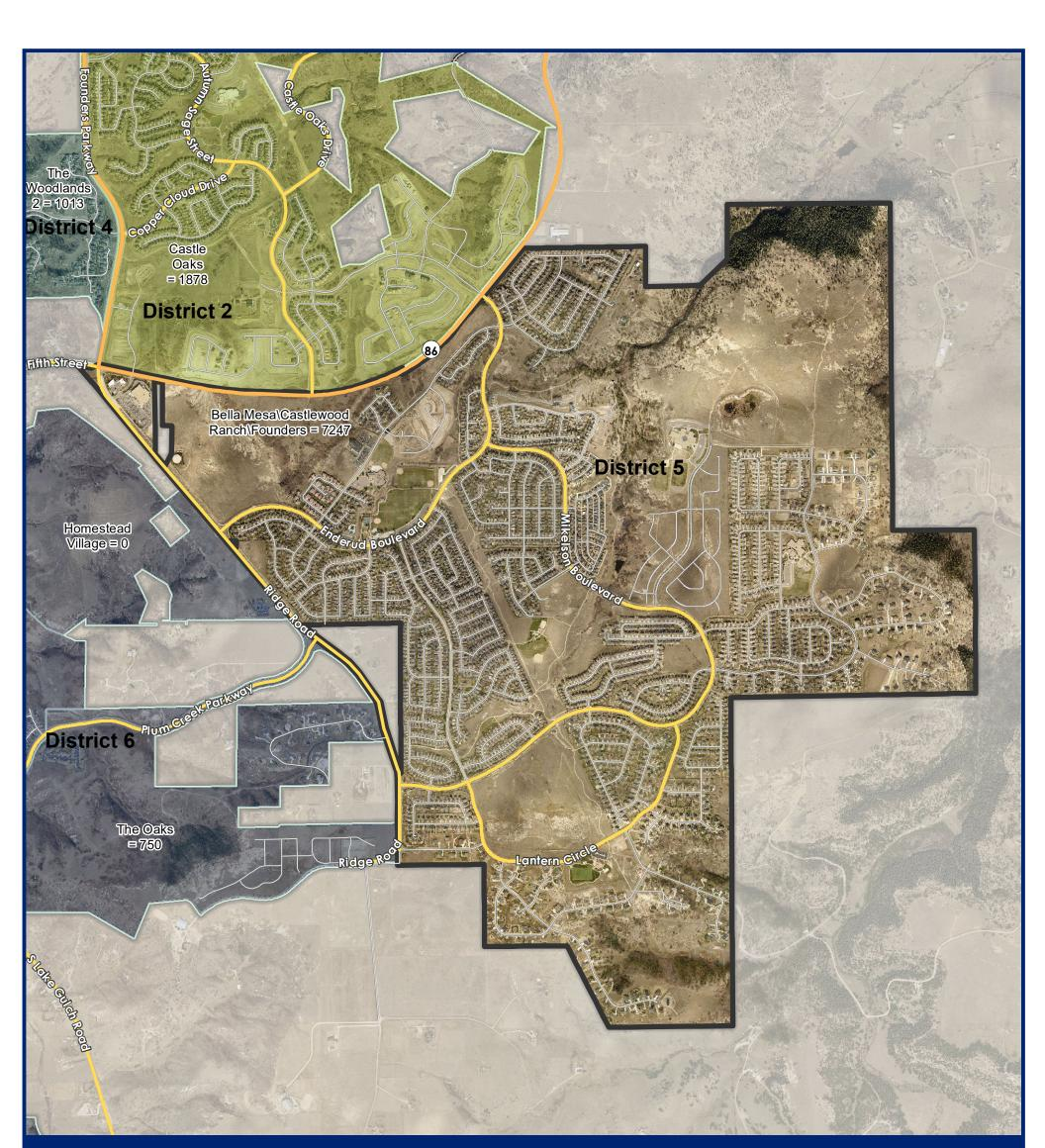







Disclaimer: The data presented has been compiled from various sources, seech of which introduces varying degrees of inaccuracies or inaconsistencies. Such discrepancies in data are inherent and in supplying this product to the public factorent comments regarding omissions, correctons, or updates please viai C Rgarv.com/disclarst part contact intermation. Copyright 200, town of Castle Rock

Coordinate System: SPCS Colorada Central (0502) Projection: Lambert Conformal Conic Datum: North American 1983 Units: Foot US Creation Date: 5/31/2018



Total Voter Count = 45,528 Evenly Divided by 6 Districts = 7,588 per District

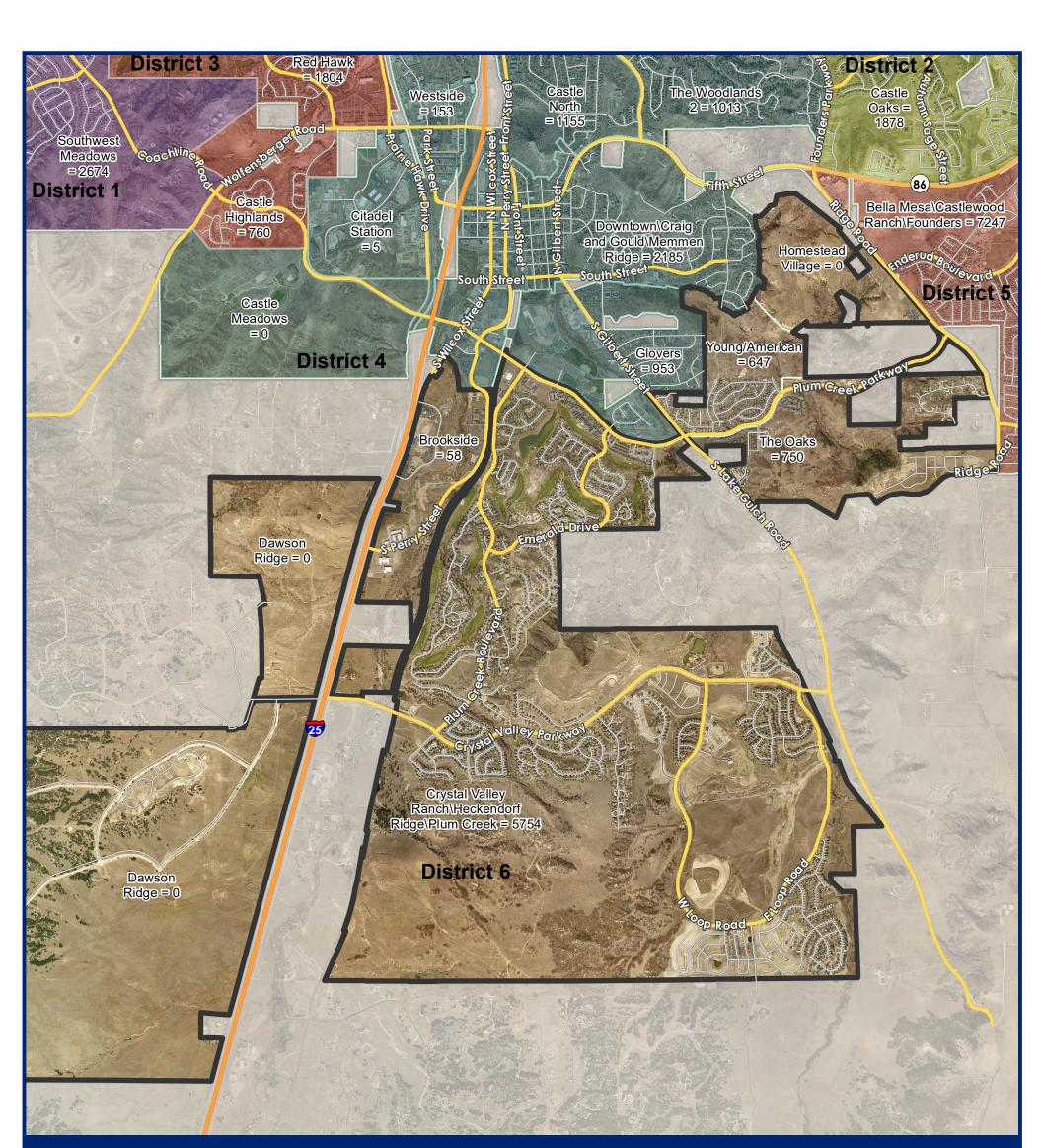
## Scenario 2A - District 5







Milles Disclaimer: The data presented has been compiled from various sources each di which introduces varying degrees of inaccuracies or incon-sistencies. Such discrepancies in data are inherent and in supplying this product to the public the Town of Castle Rock assumes no liability for this use or accuracy. For questions or comments regarding omissions, correc lons, or updates pieces will CRgov.com/directory for contact informatio Copyright 2018. Town of Castle Rock Coordinate System: SPCS Colorado Central (502) Projection: Cambet Conference Datum: North American 1983 Units: Fool US Creation Date: 5/31/2018



Total Voter Count = 45,528 Evenly Divided by 6 Districts = 7,588 per District

#### Scenario 2A - District 6







Disclaimer: The data presented has been compiled from various sources, each of which hitraduces varying degrees of inaccuracies or inconsitencies. Such discrepancies in data are inherent and in supplying this product to the public the Town of Castle Rock assumes no liability for its use or accuracy. For questions or comments regarding omissions, corrections, or updates please with Cgave.com/directory for contact information. Copyright 2018. Town of Castle Rock

Coordinate System: SPCS Colorado Central (0502) Projection: Lambert Conformal Conic Datum: North American 1983 Units: Foot US Creation Date: 5/31/2018