YOUR STORAGE CENTER AT CASTLE ROCK PLANNED DEVELOPMENT PLAN

(INCLUDES AN AMENDMENT TO A PORTION OF THE PLUM CREEK WEST P.U.D.)

A PORTION OF THE SOUTHEAST 1/4 OF SECTION 15, TOWNSHIP 8 SOUTH, RANGE 67 WEST OF THE 6TH PRINCIPAL MERIDIAN TOWN OF CASTLE ROCK, COUNTY OF DOUGLAS, STATE OF COLORADO

LEGAL DESCRIPTION

A TRACT OF LAND SITUATED IN THE SOUTHEAST 1/4 OF SECTION 15, TOWNSHIP 8 SOUTH, RANGE 67 WEST OF THE 6TH PRINCIPAL MERIDIAN, DOUGLAS COUNTY,

COMMENCING AT THE NORTHEAST CORNER OF THE SOUTHEAST 1/4 OF SECTION 15 AND CONSIDERING THE EAST LINE OF THE SOUTHEAST 1/4 OF SECTION 15 TO BEAR SOUTH 00 DEGREES 10 MINUTES 41 SECONDS EAST WITH ALL BEARINGS CONTAINED HEREIN RELATIVE THERETO:

THENCE SOUTH 00 DEGREES 10 MINUTES 41 SECONDS EAST ALONG SAID EAST LINE A DISTANCE OF 678.00 FEET TO THE TRUE POINT OF BEGINNING: THENCE SOUTH 00 DEGREES 10 MINUTES 41 SECONDS EAST ALONG SAID EAST LINE A DISTANCE OF 202.54 FEET;

THENCE NORTH 83 DEGREES 36 MINUTES 26 SECONDS WEST A DISTANCE OF 353.07 FEET;

THENCE NORTH 12 DEGREES 09 MINUTES 04 SECONDS EAST A DISTANCE OF 202.23 FEET; THENCE SOUTH 83 DEGREES 36 MINUTES 36 SECONDS EAST A DISTANCE OF 309.60 FEET TO THE POINT OF BEGINNING.

THIS PROPERTY DESCRIPTION WAS PREPARED UNDER THE DIRECT SUPERVISION OF DAVID E. ARCHER (P.L.S. 6935), 105 WILCOX STREET, CASTLE ROCK, CO 80104.

A TRACT OF LAND SITUATED IN THE NORTHEAST 1/4 OF THE SOUTHEAST 1/4 OF SECTION 15, TOWNSHIP 8 SOUTH, RANGE 67 WEST OF THE 6TH PRINCIPAL MERIDIAN, DOUGLAS COUNTY, COLORADO, MORE PARTICULARLY DESCRIBED AS FOLLOWS:

COMMENCING AT THE NORTHEAST CORNER OF SAID SOUTHEAST 1/4;

THENCE SOUTHERLY ALONG THE EAST LINE OF SAID SOUTHEAST 1/4 A DISTANCE OF 678.00 FEET:

THENCE NORTHWESTERLY ON AN ANGLE TO THE RIGHT OF 96 DEGREES 34 MINUTES 15 SECONDS A DISTANCE OF 309.60 FEET TO THE TRUE POINT OF BEGINNING;

THENCE CONTINUING NORTHWESTERLY ALONG THE LAST MENTIONED COURSE A DISTANCE OF 296.00 FEET TO A POINT ON THE EAST LINE OF INTERSTATE 25;

THENCE SOUTHWESTERLY ON AN ANGLE TO THE LEFT OF 73 DEGREES 39 MINUTES 00 SECONDS ALONG SAID EAST LINE A DISTANCE OF 106.00 FEET

THENCE SOUTHEASTERLY ON AN ANGLE TO THE LEFT OF 106 DEGREES 21 MINUTES 00 SECONDS A DISTANCE OF 315.58 FEET THENCE NORTHEASTERLY ON AN ANGLE TO THE LEFT OF 84 DEGREES 14 MINUTES 30 SECONDS A DISTANCE OF 102.23 FEET TO THE POINT OF BEGINNING.

PARCEL C:

A TRACT OF LAND SITUATED IN THE NORTHEAST 1/4 OF THE SOUTHEAST 1/4 OF SECTION 15, TOWNSHIP 8 SOUTH, RANGE 67 WEST OF THE 6TH PRINCIPAL MERIDIAN, DOUGLAS COUNTY, COLORADO, MORE PARTICULARLY DESCRIBED AS FOLLOWS: COMMENCING AT THE NORTHEAST CORNER OF SAID SOUTHEAST 1/4;

THENCE SOUTHERLY ALONG THE EAST LINE OF SAID SOUTHEAST 1/4 A DISTANCE OF 678.00 FEET;

THENCE NORTHWESTERLY ON AN ANGLE TO THE RIGHT OF 96 DEGREES 34 MINUTES 15 SECONDS A DISTANCE OF 309.60 FEET;

THENCE SOUTHWESTERLY ON AN ANGLE TO THE LEFT OF 84 DEGREES 14 MINUTES 30 SECONDS A DISTANCE OF 102.23 FEET TO THE TRUE POINT OF BEGINNING; THENCE NORTHWESTERLY ON AN ANGLE TO THE RIGHT OF 84 DEGREES 14 MINUTES 30 SECONDS A DISTANCE OF 315.58 FEET TO THE EAST LINE OF INTERSTATE

THENCE SOUTHERLY ON AN ANGLE TO THE LEFT OF 73 DEGREES 39 MINUTES 00 SECONDS ALONG SAID EAST LINE A DISTANCE OF 103.69 FEET

THENCE SOUTHEASTERLY ON AN ANGLE TO THE LEFT OF 106 DEGREES 21 MINUTES 00 SECONDS A DISTANCE OF 334.74 FEET

THENCE NORTHEASTERLY ON AN ANGLE TO THE LEFT OF 84 DEGREES 14 MINUTES 30 SECONDS A DISTANCE OF 100.00 FEET TO THE POINT OF BEGINNING, COUNTY OF DOUGLAS, STATE OF COLORADO.

PDP STANDARD NOTES

- 1. THE MINERAL RIGHTS ASSOCIATED WITH THIS DEVELOPMENT HAVE NOT BEEN SEVERED. NOTIFICATION OF DEVELOPMENT HEARINGS BEFORE PLANNING COMMISSION AND TOWN COUNCIL MUST BE PROVIDED TO OWNERS OF MINERAL ESTATES.
- 2. A PORTION OF THIS SITE LIES WITHIN FEMA FLOOD ZONE AH AND ZONE X PER MAP NUMBER 08035C0301G DATED MARCH 16, 2016. NO STRUCTURES SHALL BE PERMITTED IN THE APPROVED 100-YEAR FLOOD PLAIN.
- 3. A CLOMR WILL BE SUBMITTED AT THE TIME OF SITE DEVELOPMENT PLAN, IF NECESSARY.
- 4. THIS SITE IS WITHIN THE TOWN OF CASTLE ROCK TANK 4 BLUE WATER PRESSURE ZONE. ALL-WEATHER (CONCRETE OR ASPHALT) SURFACED ACCESS ROADS CAPABLE OF WITHSTANDING THE IMPOSED LOADS OF FIRE APPARATUS (75,000 LBS.) AND
- ALL REQUIRED FIRE HYDRANTS SHALL BE INSTALLED AND MADE SERVICEABLE PRIOR TO AND DURING ALL CONSTRUCTION. 6. RIGHT-OF-WAY FOR INGRESS AND EGRESS FOR EMERGENCY VEHICLES IS GRANTED OVER, ACROSS, ON AND THROUGH ANY AND ALL PRIVATE ROADS AND

PLANNING COMMISSION RECOMMENDATION:


THIS PLANNED DEVELOPMENT PLAN WAS RECOMMENDED FOR APPROVAL BY THE PLANNING COMMISSION OF THE TOWN OF CASTLE ROCK, COLORADO, ON THE ______ DAY OF ______ , 2017.

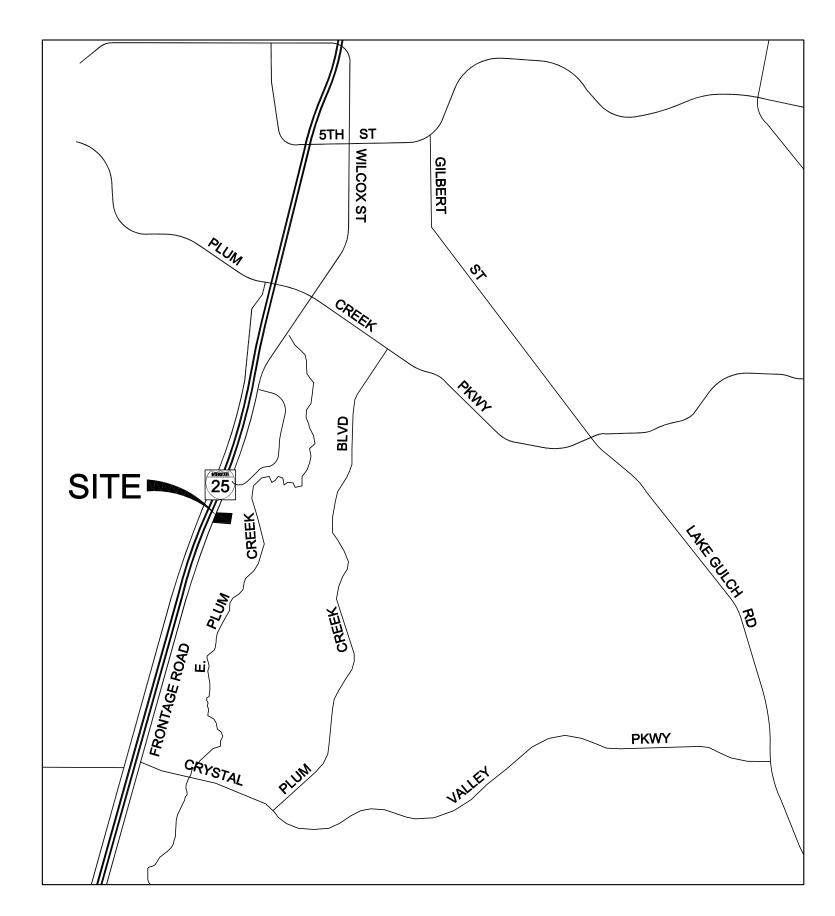
CHAIRMAN

DIRECTOR OF DEVELOPMENT SERVICES

TOWN COUNCIL APPROVAL

THIS PLANNED DEVELOPMENT PLAN WAS APPROVED BY THE TOWN COUNCIL OF THE TOWN OF CASTLE ROCK, COLORADO, ON THE





		VICIN	ITY	M	AP)
	2000	GRAPHI	csc 0	ALE 10	_	200
NORTH						
		1 INCH =2	2000	FEE	ĒΤ	

SHEET INDEX 1 - COVER SHEET 2 - PLANNED DEVELOPMENT PLAN

SUMMARY TABLE					
USE AREA	ACRES	% OF TOTAL			
LIGHT INDUSTRIAL (LI)	2.33	78%			
OPEN SPACE					
PRIVATE	0.60	20%			
PUBLIC	0	0			
R.O.W. DEDICATION	0.06	2%			
PUBLIC LAND DEDICATION*	0	0			
TOTAL	2.99	100%			

*CASH-IN-LIEU OF PUBLIC LAND DEDICATION

OWNER

CACTUS MOON MAIZELAND LLC 2407 MORNINGVIEW TRAIL CASTLE ROCK, CO 80109 CONTACT: MIKE HUMPHREY PHONE: (303) 594-1194 mike@yourstoragecenter.com

APPLICANT PLANNER YOUR STORAGE CENTER AT CASTLE ROCK LLC 18006 E. GRAND AVE. 2407 MORNINGVIEW TRAIL AURORA, CO 80015 CASTLE ROCK, CO 80109 CONTACT: AARON THOMPSON **CONTACT: MIKE HUMPHREY** PHONE: (303) 317-3000 PHONE: (303) 594-1194 aaron@aperiopc.com mike@yourstoragecenter.com

CIVIL ENGINEER APERIO PROPERTY CONSULTANTS KELLY DEVELOPMENT SERVICES 9301 SCRUB OAK LANE LONE TREE, CO 80124 CONTACT: GREG KELLY PHONE: (303) 888-6338 greg@kellydev.com

SURVEYOR DAVID E. ARCHER & ASSOC., INC. 105 WILCOX CASTLE ROCK, CO 80104 **CONTACT: MIKE ARCHER** PHONE: (303) 688-4642 mike.archer@davidearcher.com

DEPUTY

OWNERSHIP CERTIFICATION:

THE UNDERSIGNED ARE ALL OF THE OWNERS OF CERTAIN LANDS IN THE TOWN OF CASTLE ROCK, COUNTY OF DOUGLAS AND STATE OF CACTUS MOON MAIZELAND, LLC, A COLORADO LIMITED LIABILITY COMPANY THE FOREGOING INSTRUMENT WAS ACKNOWLEDGED BEFORE ME THIS DAY OF CACTUS MOON MAIZELAND, LLC. WITNESS MY HAND AND SEAL. MY COMMISSION EXPIRES: NOTARY PUBLIC TITLE CERTIFICATION , AN AUTHORIZED REPRESENTATIVE OF COMPANY LICENSED TO DO BUSINESS IN THE STATE OF COLORADO, HAVE MADE AN EXAMINATION OF THE PUBLIC RECORDS AND STATE THAT ALL OWNERS, MORTGAGEES AND LIENHOLDERS OF THE PROPERTY ARE LISTED IN THE CERTIFICATE OF OWNERSHIP AND LIENHOLDER SUBORDINATION CERTIFICATE. AUTHORIZED REPRESENTATIVE AND TITLE TITLE INSURANCE COMPANY THE FOREGOING INSTRUMENT WAS ACKNOWLEDGED BEFORE ME THIS DAY OF . AS AUTHORIZED REPRESENTATIVE OF WITNESS MY HAND AND SEAL. MY COMMISSION EXPIRES: NOTARY PUBLIC SURVEYOR'S CERTIFICATE: I, DAVID E. ARCHER, A REGISTERED PROFESSIONAL LAND SURVEYOR IN THE STATE OF COLORADO, DO HEREBY CERTIFY THAT THE SURVEY AND LEGAL DESCRIPTION REPRESENTED BY THE PLANNED DEVELOPMENT PLAN WAS MADE UNDER MY SUPERVISION AND THIS PLANNED DEVELOPMENT PLAN ACCURATELY REPRESENTS THAT SURVEY. DAVID E, ARCHER & ASSOCIATES, INC. **CLERK AND RECORDER CERTIFICATE:** THIS PLANNED DEVELOPMENT PLAN WAS FILED FOR RECORD IN THE OFFICE OF THE COUNTY CLERK AND RECORDED OF DOUGLAS COUNTY AT ______ ON THE _____ DAY OF ______ , 2017; RECEPTION NO. _ DOUGLAS COUNTY CLERK AND RECORDER



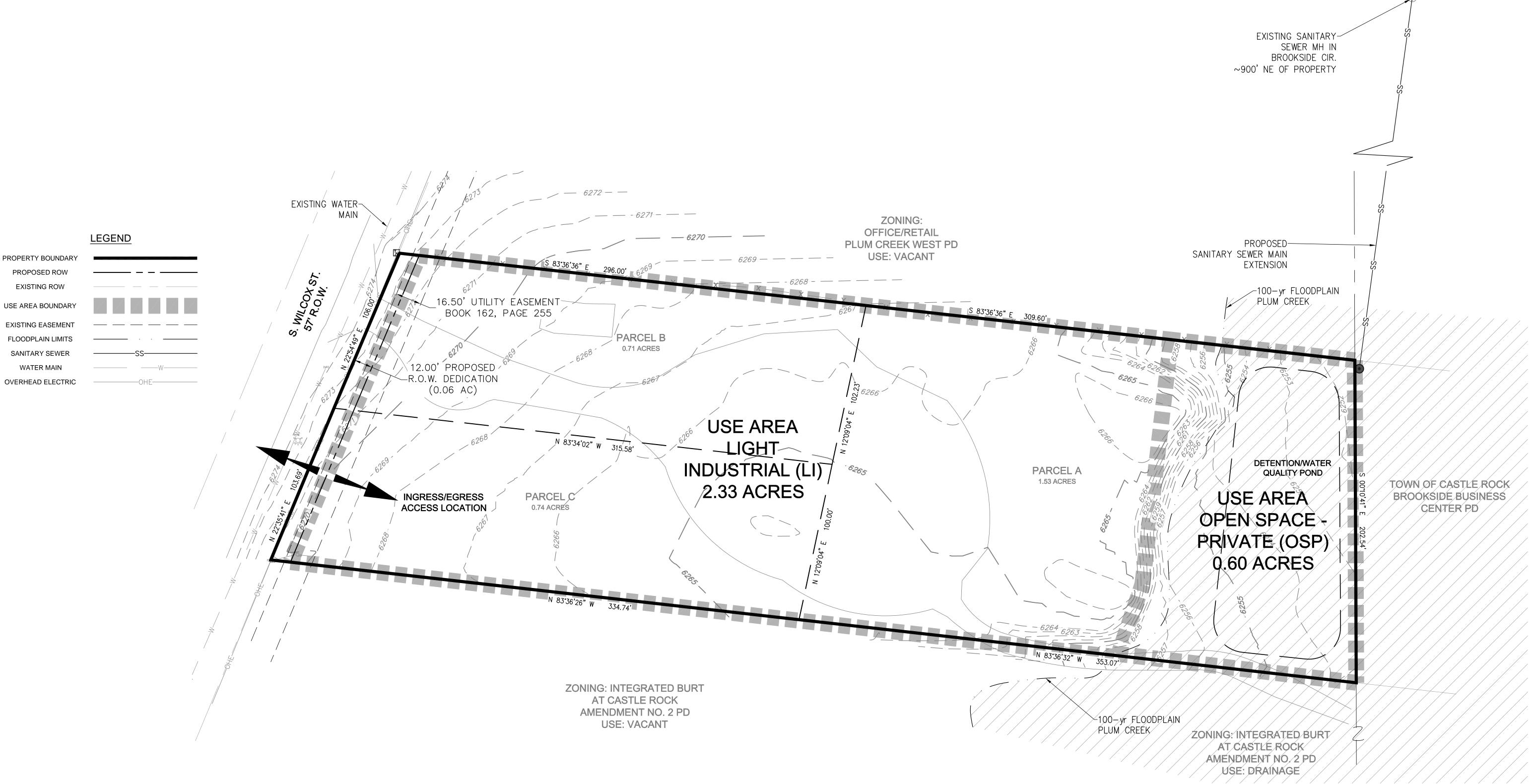
YOUR STORAGE CENTER AT CASTLE ROCK PLANNED DEVELOPMENT PLAN

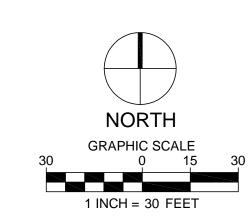
PROJECT NO. PDP17-0005

YOUR STORAGE CENTER AT CASTLE ROCK PLANNED DEVELOPMENT PLAN

(INCLUDES AN AMENDMENT TO A PORTION OF THE PLUM CREEK WEST P.U.D.)

A PORTION OF THE SOUTHEAST 1/4 OF SECTION 15, TOWNSHIP 8 SOUTH, RANGE 67 WEST OF THE 6TH PRINCIPAL MERIDIAN TOWN OF CASTLE ROCK, COUNTY OF DOUGLAS, STATE OF COLORADO





Aperio
Property Consultants, llc

18006 E. GRAND AVE. AURORA, CO 80015 PHONE 303.317.3000

PLANNED
DEVELOPMENT PLAN

YOUR STORAGE CENTER AT CASTLE ROCK
PLANNED DEVELOPMENT PLAN

PROJECT NO. PDP17-0005