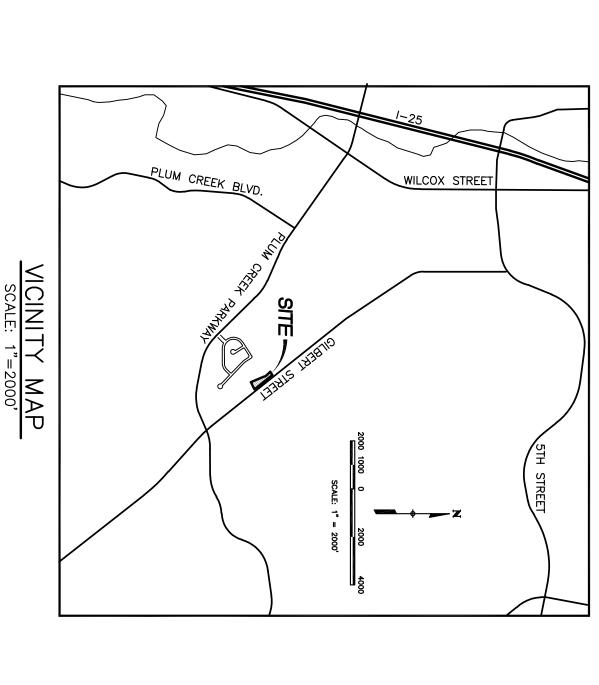
GENERAL

1. THE TOWN OF C.

THE TOWN OF CASTLE ROCK REQUIRES THAT MAINTENANCE ACCESS BE PROVIDED TO ALL STORM DRAINAGE FACILITIES TO ASSURE CONTINUOUS OPERATIONAL CAPABILITY OF THE SYSTEM. THE PROPERTY OWNER, SUBSEQUENT OWNERS, HEIRS, SUCCESSORS AND ASSIGNS SHALL BE RESPONSIBLE FOR THE MAINTENANCE OF ALL DRAINAGE FACILITIES INCLUDING, BUT NOT LIMITED TO, INLETS, PIPES, CULVERTS, CHANNELS, DITCHES, HYDRAULIC STRUCTURES, AND DETENTION BASINS LOCATED ON THIS PROPERTY, UNLESS MODIFIED BY THE SUBDIVISION IMPROVEMENTS AGREEMENT. SHOULD THE OWNER FAIL TO ADEQUATELY MAINTAIN SAID FACILITIES, THE TOWN SHALL HAVE THE RIGHT TO ENTER SAID PROPERTY FOR THE PURPOSES OF OPERATION AND MAINTENANCE. ALL SUCH MAINTENANCE COSTS WILL BE ASSESSED TO THE PROPERTY OWNER, SUBSEQUENT OWNERS, HEIRS, SUCCESSORS AND ASSIGNS. THE MAINTENANCE COSTS SHALL INCLUDE ALL ACTUAL COSTS FOR LABOR, EQUIPMENT AND MAINTENANCE COSTS SHALL INCLUDE ALL ACTUAL COSTS FOR LABOR, EQUIPMENT AND MAINTENANCE COSTS FEE.

PMEN EEK T AEZ ト NHI

TOWN OF CASTLE ROCK, OCATED IN THE NW 1/4, SEC OF CASTLE ROCK, COUNTY (1.15 **ACRES** OF DOUGLAS. \$ S STATE R. 67 W, OF COLORADO 6TH P.M.



PURSUANT TO SECTION 4.3E AND 8.2.3A OF THE TOWN OF CASTLE ROCK LANDSCAPE REGULATIONS THE PROPERTY OWNER, SUBSEQUENT OWNERS, HEIRS, SUCCESSORS AND ASSIGNS SHALL BE RESPONSIBLE FOR THE PROPER MAINTENANCE OF THE AREA SUBJECT TO THE APPROVED SITE DEVELOPMENT PLAN. LANDSCAPING WITHIN PUBLIC RIGHTS—OF—WAY IS TO BE MAINTAINED BY THE ADJACENT PRIVATE PROPERTY OWNER OR THE HOMEOWNER/PROPERTY OWNER ASSOCIATION, AS APPLICABLE. LANDSCAPING SHALL BE CONTINUOUSLY MAINTAINED INCLUDING NECESSARY WATERING, WEEDING, PRUNING, MOWING, PEST CONTROL, AND REPLACEMENT OF DEAD OR DISEASED PLANT MATERIAL. UPON WRITTEN NOTICE BY THE TOWN, THE OWNER WILL HAVE 45 DAYS TO CURE OR REPLACE DAMAGED OR DEAD LANDSCAPE MATERIAL. IN THE CASE OF DISEASED LANDSCAPE MATERIAL, A SHORTER COMPLIANCE PERIOD ORDINANCE REGULATES TIMES OF SEASONAL IRRIGATION AND PROHIBITS THE WASTING OF POTABLE WATER THROUGH IMPROPER IRRIGATION.

DESCRIPTION AT CASTLE ROCK,

LOT 66, PLUM (TOWN OF CASTL COUNTY OF DOL STATE OF COLO

BASIS O F BEARINGS

6.

Ċ

THE SOUTH LINE OF PLUM CREEK AT CASTLE ROCK IS ASSUMED TO BEAR S89*48'56"W PER THE PLUM CREEK AT CASTLE ROCK PLAT. IT IS MONUMENTED AT THE WEST END BY A REBAR WITH 1-1/4" YELLOW CAP LS 20680 AND AT THE EAST END BY A 1/2" REBAR.

BENCHMARK

NO SOLID OBJECT (EXCLUDING FIRE HYDRANTS, TRAFFIC CONTROL DEVICES AND TRAFFIC SIGNS) EXCEEDING THIRTY (30) INCHES IN HEIGHT ABOVE THE FLOWLINE ELEVATIONS OF THE ADJACENT STREET, INCLUDING BUT NOT LIMITED TO BUILDINGS, UTILITY CABINETS, WALLS, FENCES, LANDSCAPE PLANTINGS, CROPS, CUT SLOPES, AND BERMS SHALL BE PLACED WITHIN SIGHT DISTANCE LINES AND SIGHT DISTANCE EASEMENTS.

APPROVAL OF THIS CONCEPTUAL SITE DEVELOPMENT PLAN DOES NOT CONSTITUTE APPROVAL OF ANY DEVIATIONS FROM TOWN OF CASTLE ROCK REGULATIONS AND STANDARDS. ALL DEVIATIONS FROM TOWN REGULATIONS AND STANDARDS ARE SUBJECT TO THE APPROPRIATE PROCEDURES FOR APPROVAL.

THE DEVELOPER SHALL CONFORM TO THE TOWN OF CASTLE ROCK "WATER USE MANAGEMENT PROGRAM IMPLEMENTATION POLICY", AS AMENDED FROM TIME TO TIME, FOR THIS PROJECT.

ANY STREET SIGNS, STRIPING, STREET LIGHTS AND CURB RAMPS ARE CONCEPTUAL ONLY AND SUBJECT TO TOWN REVIEW WITH THE CONSTRUCTION DOCUMENTS. THESE ITEMS SHALL COMPLY WITH THE TOWN OF CASTLE ROCK'S REGULATIONS, STANDARDS AND REQUIREMENTS.

ACCORDING TO FEMA FLOOD INSURANCE RATE MAP 08035C0301G DATED MARCH 16, 2016 THIS SITE IS LOCATED IN ZONE X WHICH IS DEFINED AS "AREAS DETERMINED TO BE OUTSIDE THE 0.2% ANNUAL CHANCE FLOODPLAIN" AND ZONE AE WHICH IS DEFINED AS "BASE FLOOD ELEVATIONS DETERMINED. THE BASE FLOOD ELEVATION CROSS—SECTIONS ARE SHOWN HEREON. THIS PROPERTY DOES NOT APPEAR TO CONTAIN ANY WETLAND AREAS.

THE LANDSCAPE AND IRRIGATION PLANS CONTAINED IN THE SITE DEVELOPMENT PLAN ARE CONCEPTUAL ONLY AND SUBJECT TO CHANGE WITH REVIEW OF THE CONSTRUCTION DOCUMENTS.

DOUGLAS 3-1/4" A TOP OF S BLVD. EL AS COUNTY CONTROL MONUMENT 3020015.

ALUMINUM CAP LOCATED IN THE NORTHEAST CORNER,
STORM INLET, SOUTH ENTRANCE TO 959 PLUM CREEK
ELEVATION: 6255.22 (NAVD88)

OWNERSHIP CERTIFICATION:

12.

70.

THIS SITE IS ZONED PLUM CREEK RIDGE PD AMENDMENT NO. 1.

ALL PROPOSED UTILITY, DRAINAGE, EMERGENCY ACCESS, SIGHT DISTANCE AND PUBLIC ACCESS/TRAIL EASEMENTS AS SHOWN ON THE SITE DEVELOPMENT PLAN SHALL BE GRANTED TO THE TOWN OF CASTLE ROCK BY SEPARATE DOCUMENT.

BY: PLUM CREEK ASSOCIATES, LLC, THE UNDERSIGNED ARE ALL OF THE OWNERS HEREON IN THE TOWN OF CASTLE ROCK. A COLORADO LIMITED LIABILITY COMPANY

NOTARY BLOCK SUBSCRIBED AND SIGNED TITLE: SIFT DAY 20

0 T

Σ

DAY

PLUM CREEK BY_ ASSOCIATES, LLC.

WITNESS MY HAND AND OFFICIAL

FIRE NOTES

1. IF FIRE APPARATUS ACCESS ROADS OR WATER SUPPLY
BE INSTALLED, SUCH PROTECTION SHALL BE INSTALLED
VERTICAL CONSTRUCTION.

AND AND

FIRE PROTECTION IS REQUIRED MADE SERVICEABLE PRIOR TO

A SIGN PERMIT FOR EACH SIGN MUST BE OBTAINED FROM THE TOWN OF CASTLE ROCK BUILDING DIVISION PRIOR TO PLACING ANY SIGN ON THE PROPERTY. ALL SIGNS MUST COMPLY WITH THE PROVISIONS OF TITLE 19 (SIGN CODE REGULATIONS) OF THE MUNICIPAL CODE.

RETAINING WALLS, SECTIONS OF RETAINING WALLS 4—FEET IN HEIGHT OR HIGHER WALLS MUST BE DESIGNED BY A STRUCTURAL ENGINEER LICENSED IN THE STATE AND MUST RECEIVE A BUILDING PERMIT FROM THE TOWN OF CASTLE ROCK PRIOR ISSUANCE OF THE PUBLIC WORKS PERMIT.

검육유

TIERED COLORADO THE

UNLESS OTHERWISE NOTED, ALL LOTS SHALL HAVE A 10—FOOT UTILITY EASEMENT ALONG THE FRONT AND REAR LOT LINES AND ALONG ALL PUBLIC RIGHTS—OF—WAY AND SHALL HAVE 5—FOOT UTILITY EASEMENTS ALONG EACH SIDE LOT LINE. THESE UTILITY EASEMENTS ARE FOR THE INSTALLATION, MAINTENANCE AND OPERATION OF UTILITIES AND DRAINAGE FACILITIES INCLUDING, BUT NOT LIMITED TO STREET LIGHTS, ELECTRIC LINES, GAS LINES, CABLE TELEVISION LINES, FIBER OPTIC LINES AND TELEPHONE LINES, AS WELL AS PERPETUAL RIGHT FOR INGRESS AND EGRESS FOR INSTALLATION, MAINTENANCE AND REPLACEMENT OF SUCH LINES.

ALL EMERGENCY ACCESS ROADS, EMERGENCY ACCESS GATES AND SIGNAGE SHALL COMPLY WITH THE TOWN OF CASTLE ROCK FIRE DEPARTMENT REQUIREMENTS AND SHALL BE MAINTAINED BY METROPOLITAN DISTRICT, HOMEOWNERS ASSOCIATION, OR OTHER PROPERTY MANAGEMENT

FIRE HYDRANT(S) ARE REQUIRED TO BE INSTALLED DURING THE TIME OF CONSTRUCTION.

AND MADE SERVICEABLE

PRIOR

70

NOTARY PUBLIC MY COMMISSION

EXPIRES

$\Pi\Pi LE$ ERTIFICATION

GNED THIS

AUTHORIZED

NOTARY BLOCK NAME

SUBSCRIBED AND SWORN TO BEFORE DAY

COMPANY, A TITLE INSURANCE COMPANY LICENSED TO DO BUSINESS IN THE STATE OF COLORADO, HAVE MADE AN EXAMINATION OF THE PUBLIC RECORDS AND STATE THAT ALL OWNERS, MORTGAGEES AND LIENHOLDERS OF THE PROPERTY ARE LISTED IN THE CERTIFICATE OF OWNERSHIP AND LIENHOLDER SUBORDINATION CERTIFICATE

DAY

20

ნ.

DEAD-END FIRE ACCESS ROADS IN EXCESS OF 150 FEET SHALL FOR TURNING AROUND FIRE APPARATUS.

PROVIDE

AN APPROVED AREA

FIRE APPARATUS ACCESS ROADS SHALL HAVE AN UNOBSTRUCTED WIDTH OF NOT LESS THAN 20 FEET, EXCLUSIVE OF SHOULDERS, EXCEPT FOR APPROVED SECURITY GATES AND AN UNOBSTRUCTED VERTICAL CLEARANCE OF NOT LESS THAN 13 FEET, 6 INCHES.

APPROVED FIRE APPARATUS ACCESS ROADS SHALL BE PROVIDED FOR EVERY FACILITY, BUILDING OR PORTION OF A BUILDING CONSTRUCTED OR MOVED INTO, OR WITHIN THE JURISDICTION. THE FIRE APPARATUS ACCESS ROAD SHALL EXTEND TO WITHIN 150 FEET OF ALL PORTIONS OF THE FACILITY AND ALL PORTIONS OF THE EXTERIOR WALLS OF THE FIRST STORY OF THE BUILDING AS MEASURED BY AN APPROVED ROUTE AROUND THE EXTERIOR OF THE BUILDING OR FACILITY.

FIRE APPARATUS ACCESS ROADS SHALL BE DESIGNED AND MAINTAINED TO SUPPORT THE IMPOSED LOADS OF FIRE APPARATUS WEIGHING AT LEAST 75,000 POUNDS, AND SHALL BE SURFACED SO AS TO PROVIDE ALL—WEATHER DRIVING CAPABILITIES. THE TERM "ALL—WEATHER DRIVING CAPABILITIES" HAS BEEN INTERPRETED TO MEAN EITHER CONCRETE OR ASPHALT, OR OTHER APPROVED DRIVING SURFACE DESIGNED BY AN ENGINEER AND APPROVED BY THE FIRE DEPARTMENT.

O PARKING FIRE LANE"SIGNS ARE REQUIRED IN AREAS THAT MEET THE FOLLOWING CRITERIA AND IN AREAS DESIGNATED BY THE FIRE PREVENTION BUREAU. SIGNS SHALL BE POSTED ON ONE SIDES OF FIRE ACCESS ROADWAYS, PUBLIC OR PRIVATE ROADWAYS AND DRIVEWAYS LESS IAN 26 FEET WIDE. SIGNS SHALL BE POSTED ON ONE SIDE ONLY OF FIRE ACCESS DADWAYS, PUBLIC OR PRIVATE ROADWAYS OR DRIVEWAYS BETWEEN 26 FEET WIDE AND 32 PUBLIC OR PRIVATE DADWAYS OR DRIVEWAYS, PUBLIC OR PRIVATE DADWAYS OR DRIVEWAYS GREATER THAN OR EQUAL TO32 FEET WIDE.

IT IS THE RESPONSIBILITY OF THE PROPERTY OWNER TO MAINTAIN DRIVE LANES FOR MERGENCY VEHICLE INGRESS AND EGRESS, INCLUDING SNOW REMOVAL.

WITNESS MY H/ AND AND OFFICIAL SEAL.

NOTARY PUBLIC

EXPIRES

CIVIL ENGINEER'S STATEMENT

I, BRIAN KROMBEIN, BEING A REGISTERED PROFESSIONAL ENGINEER IN THE STATE OF COLORADO, HEREBY ATTEST THAT ALL GRADING, UTILITY AND DRAINAGE IMPROVEMENTS IDENTIFIED ON THIS SITE DEVELOPMENT PLAN AMENDMENT HAVE BEEN DESIGNED AND ENGINEERED IN CONFORMANCE WITH ALL TOWN OF CASTLE ROCK PUBLIC WORKS CONSTRUCTION STANDARDS.

REGISTERED ENGINEER BRIAN KROMBEIN, PE, PLS. COLORADO PE NO. 34294

SURVEYOR'S CERTIFICATE

I, BRIAN KROMBEIN, A REGISTERED PROFESSIONAL LAND SURVEYOR IN THE STATE OF COLORADO, DO HEREBY CERTIFY THAT THE SURVEY AND LEGAL DESCRIPTION REPRESENTED BY THIS SITE DEVELOPMENT PLAN WAS MADE UNDER MY SUPERVISION AND THE MONUMENTS SHOWN THEREON ACTUALLY EXIST AND THE SITE DEVELOPMENT PLAN AMENDMENT ACCURATELY REPRESENTS THAT SURVEY.

REGISTERED LAND SURVEYOR BRIAN KROMBEIN, PE, PLS. COLORADO PLS NO. 38344

WATER RIGHTS DEDICATION AGREEMENT

THE PROVISION OF MUNICIPAL WATER TO THIS SUBDIVISION IS SUBJECT TO THE TERMS AND CONDITIONS OF THE PLUM CREEK RIDGE DEVELOPMENT AGREEMENT, RECORDED ON THE 4TH DAY OF SEPTEMBER, 2014 AT RECEPTION NO. 2014050338 AND ACCORDINGLY 11 SFE ARE DEBITED FROM THE WATER BANK.

SITE DATA TABLE

ZONING	PLUM CREEK RIDGE AT CASTLE	E AT CASTLE ROCK PD
ITEM	PD REQUIREMENT	PROPOSED
NUMBER OF UNITS	12 MAX.	10
DENSITY	8.82 DU/AC FOR PA-2	8.70 DU/AC (PHASE 3 — THIS SDP)
BUILDING SETBACKS FROM FRONT PROPERTY LINE FROM OSD AND OSP	10' 15'	17.4' 49.2'
BUILDING SEPARATION FRONT AND REAR SEPARATION SIDE TO REAR SEPARATION SIDE TO SIDE SEPARATION (3 STORY)	35' 25' 15'	N/A N/A 15'
BUILDING HEIGHT (3—STORY, PITCHED ROOF)	50'	35.73'
PARKING	20 (2 SPACES/UNIT)	28
OPEN SPACE	9,998 SF (0.23 AC.)	30,027 SF (0.69 AC.)
WATER TAPS	I	10 DOMESTIC @ 3/4" 1 IRRIGATION @ 3/4"

BUILDING	
AREA	

UTILIZATION

ITEM	S.F. COVERAGE	% OF TOTAL AREA
OTAL SITE	49,989 SF (1.15 ACRES)	100%
IGHT-OF-WAY DEDICATION	0 SF	0%
UILDING AREA	5,840 SF	11.7%
ARKING AND DRIVES	12,954 SF	25.9%
IDEWALKS	1,168 SF	2.3%

VARIANCES

THIS DEVELOPMENT IS SUBJECT TO THE FOLLOWING VARIANCES: TVC17-0062 ALLOWS A VARIANCE FROM THE REQUIREMENT OF ONE LARGE TREE FOR EVERY FORTY LINEAR FEET WITHIN 16' OF BACK OF CURB ALONG GILBERT STREET DUE TO THE PRESENCE OF EXISTING OVERHEAD POWER LINES IN THIS LOCATION.

TCV18-0007 ALLOWS A RETAINING WALL AND GUARDRAIL TO BE PLACED WITHIN THE PROPOSED 30' UTILITY EASEMENT DUE TO NO OTHER VIABLE OPTIONS FOR THE ALIGNMENT OF A WATERLINE TO SERVE THE PROPOSED TOWNHOMES.

SHEET

INDEX

COVER SHEET
SITE PLAN
GENERAL GRADING PLAN
GENERAL UTILITY PLAN
LANDSCAPE CONCEPT PLAN
LANDSCAPE NOTES
BUILDING ELEVATIONS
GENERAL LIGHTING PLAN
LIGHTING DETAILS

TOWN CERTIFICATION

PLANNING COMMISSION RECOMMENDATION:

DIRECTOR 위 DEVELOPMENT SERVICES DATE

TOWN COUNCIL APPROVAL

THE SITE DEVELOPMENT PLAN AMENDMENT WAS APPROVED BY THE TOWN COUNCIL OF THE TOWN OF CASTLE ROCK, COLORADO ON THE _____ DAY OF ______

NWOT MAYOR CLERK DATE

DOUGLAS COUNTY CLERK AND RECORDER'S CERTIFICATE

THIS SITE DEVELOPMENT PLAN AMENDMENT WAS FILED FOR RECORD IN OFFICE OF THE COUNTY CLERK AND RECORDER OF DOUGLAS COUNTY & O'CLOCK ON THE ____ DAY OF ____ AT RECEPTION NO.____ AT A STATE OF THE COUNTY AND RECEPTION NO._____ AT A STATE OF THE COUNTY AND A

DOUGLAS COUNTY CLERK AND RECORDER

DEPUTY

CIVIL ENGINEERING LLC
VERMILION PEAK ENGINEERING LLC
1745 SHEA CENTER DRIVE, 4TH FLOOR
HIGHLANDS RANCH, CO 80129
720-402-6070
CONTACT: BRIAN KROMBEIN, PE, PLS

LANDSCAPE ARCHITECT

STERLING DESIGN
2009 W. LITTLETON BLVD. #300
LITTLETON, CO 80120
303-794-4724
CONTACT: MIKE HAAF

PO BOX 2464
LITTLETON, CO 80161
720-937-1473
CONTACT: ERIC HELWIG OWNER/DEVELOPER

COVER SHEET

PLUM CREEK RIDGE AT CASTLE ROCK
SITE DEVELOPMENT PLAN, AMD. #4

PROJECT NO. SDP17-0020

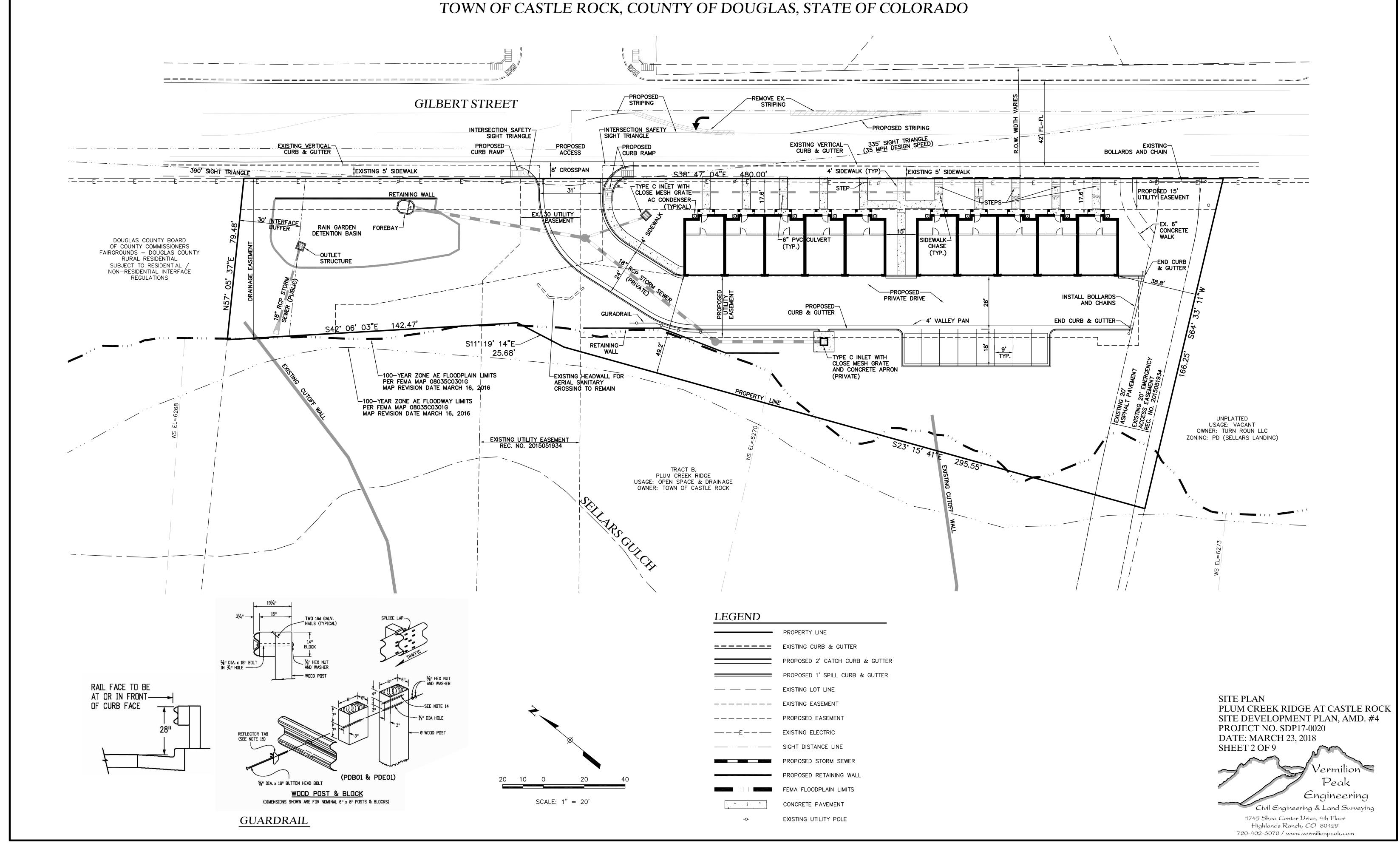
DATE: MARCH 23, 2018

SHEET 1 OF 9

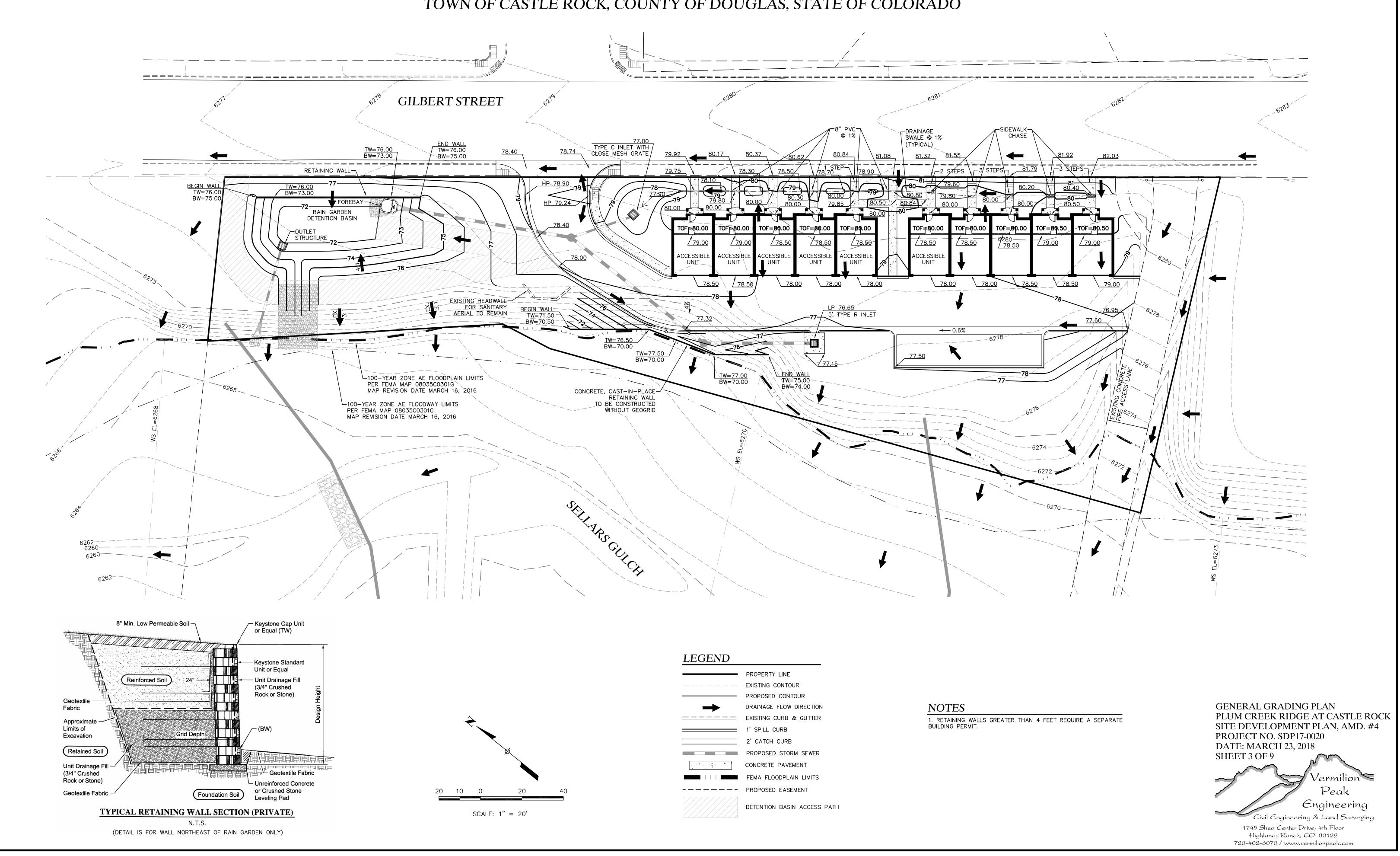
Civil Engineering & Land Sw Engineering Vermilion Peak

1745 Shea Center Drive, 4th Floor Highlands Ranch, CO 80129 0-402-6070 / www.vermilionpeak.

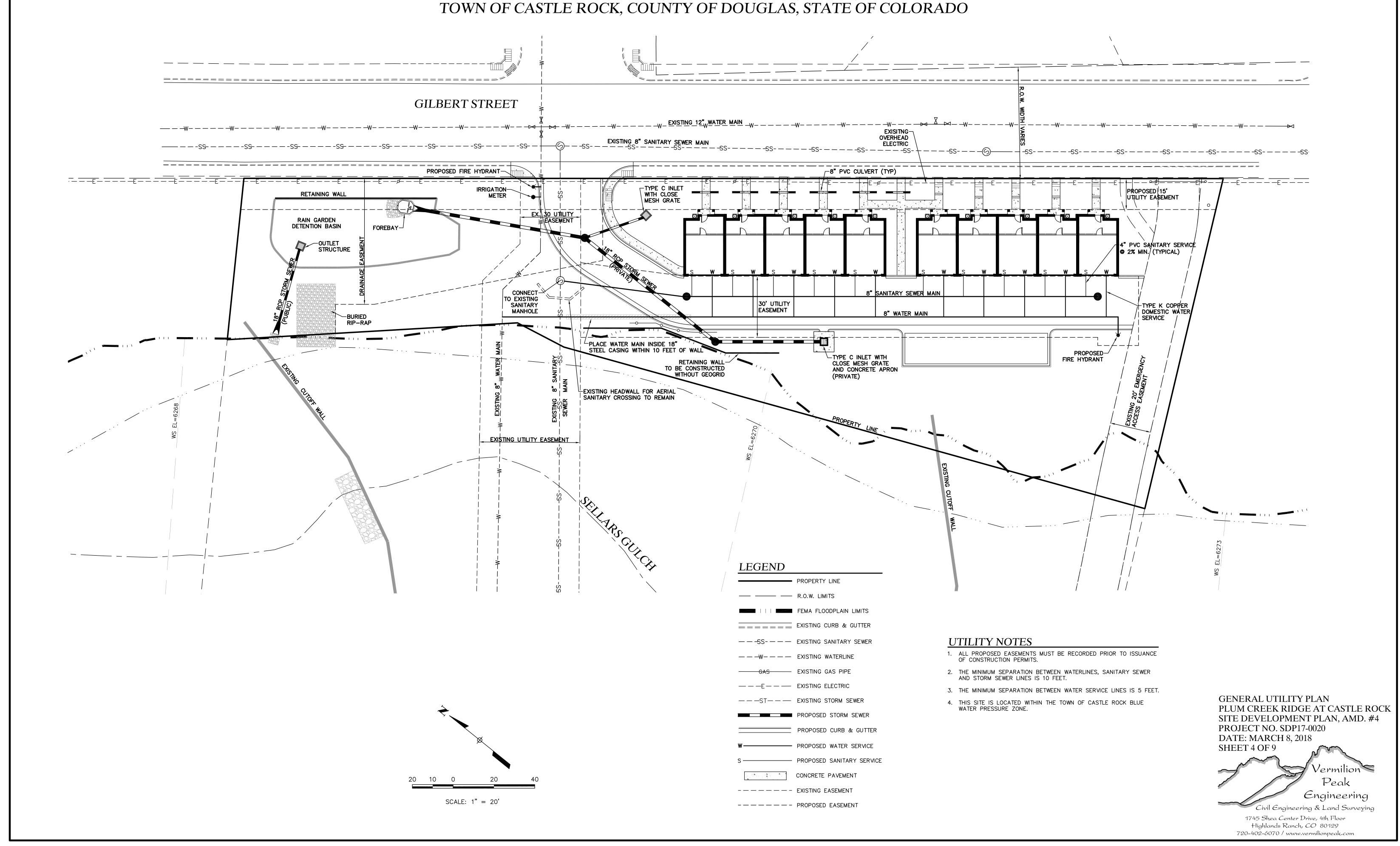
1.15 ACRES LOCATED IN THE NW 1/4, SECTION 13, T. 8 S, R. 67 W, 6TH P.M. TOWN OF CASTLE ROCK, COUNTY OF DOUGLAS, STATE OF COLORADO



1.15 ACRES LOCATED IN THE NW 1/4, SECTION 13, T. 8 S, R. 67 W, 6TH P.M. TOWN OF CASTLE ROCK, COUNTY OF DOUGLAS, STATE OF COLORADO

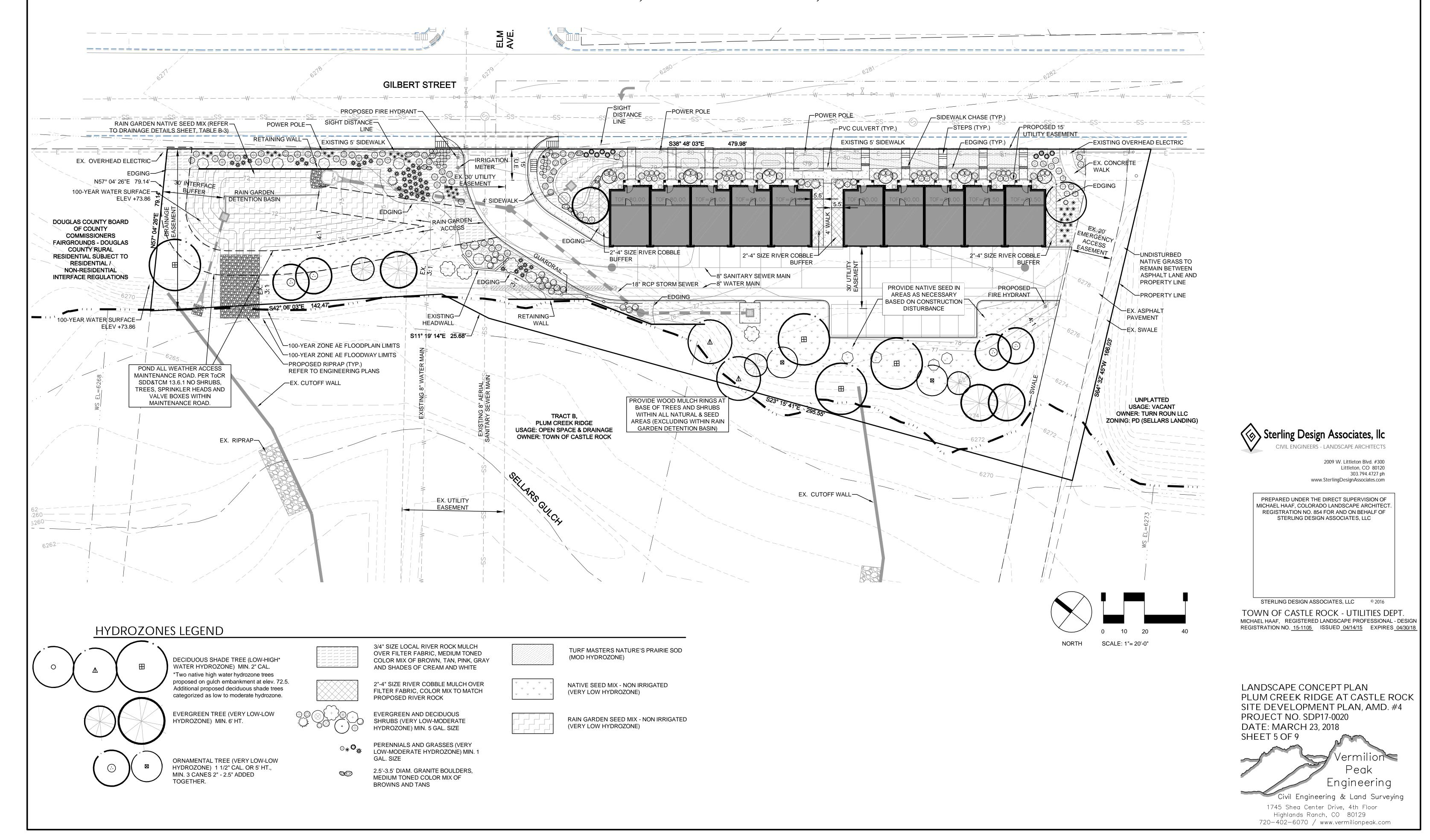


1.15 ACRES
LOCATED IN THE NW 1/4, SECTION 13, T. 8 S, R. 67 W, 6TH P.M.
OWN OF CASTLE DOCK, COUNTY OF DOLICE AS, STATE OF COLORADO



1.15 ACRES

LOCATED IN THE NW 1/4, SECTION 13, T. 8 S, R. 67 W, 6TH P.M. TOWN OF CASTLE ROCK, COUNTY OF DOUGLAS, STATE OF COLORADO



1.15 ACRES LOCATED IN THE NW 1/4, SECTION 13, T. 8 S, R. 67 W, 6TH P.M. TOWN OF CASTLE ROCK, COUNTY OF DOUGLAS, STATE OF COLORADO

LANDSCAPE WORKSHEET

Town of Castle Rock Registered Professional Michael Haaf Town of Castle Rock Registration # 15-1105 State of Colorado License Landscape Architect # 854 Company Name Sterling Design Associates, Ilc Address 2009 W. Littleton Blvd, #300, Littleton, CO 80120 Phone 303-794-4727 x210 Email Mike@SterlingDesignAssociates.com Date 02/23/18 PROJECT NAME Plum Creek Ridge at Castle Rock, SDP Amendment No. 4

Gross Site Area	Landscape Area in Sq.Ft.	Turfgrass List Species (Area in Sq.Ft.)	Nonliving Ornamental (Area in Sq.Ft.)	No. of Trees Required	No. of Trees Provided	No. of Shrubs Required	No. of Shrubs Provided	Soil Prep Amounts (In cu.yds. per 1000 Sq.Ft.)	Separate Irrigation Service Connections
49,989 SF	9,998 SF (Required = 9,998 SF (20% of gross))	1,512 SF Nature's Prairie Sod	1,572 SF	20 (2 trees per 1,000 sf of required landscape area. Min. 50% must be large tree species.)	20	40 (4 shrubs per 1,000 sf of required landscape area.)	169	4 yds/ 1,000 SF	Yes X No
Parking Lot (Area in Sq.Ft.)	Parking Lot Landscape Area (Sq. ft.)	No. of Parking Spaces	Nonliving Ornamental (Area in Sq.Ft.)	No. of Interior Landscape Islands	Minimum Width of Interior Landscaped Islands	No. of Trees Required	No. of Trees Provided	No. of Shrubs Required	No. of Shrubs Provided
3,318 SF	332 SF Required (10% of Parking Lot Area)	8	0 SF	N/A	N/A	1 (2 trees per 1,000 sf of parking lot land- scape area. Large canopy trees only.)	1	2 (4 shrubs per 1,000 sf of parking lot landscape area)	2

Note: Parking area requirement is included in and counts towards the landscape requirements for the gross site.

Revised April 2013

AREA	MEASURE- MENT	REQUIREMENT	REQUIRED TREES	PROPOSED TREES	REQUIRED SHRUBS	PROPOSED SHRUBS
Right of Wa (Gilbert Stre		1 large tree per 40 l.f. of r.o.w. & 4 shrubs per tree	(427 lf / 40 lf) x1 = 11 large trees	0 large trees*	11 x 4 = 44	44

*IREA guidelines don't allow trees within 20' of the existing overhead electric lines. Also, adequate clearance at buildings and stormwater facilities restricts tree placement.

Variance for street tree requirement per TCV17-0062. Reduction in street trees due to IREA restrictions.

LANDSCAPE WORKSHEET

			CLWUR Cha	art for the Tov	wn of Castle Rock			
Irrig. Zone	Plant Type	App Rate (inches/month)	Zone (VL, L, Mod, HW)	% of Total Area	IA (Irrigated area in sf for each zone)	LWUR (Landscape Water Use Rating)	TA (Total Area of all landscape Zones)	CLWUR (LWUF x IA/TA)
А	Drip Irrigated Shrubs, Trees & Perennials	1.45	VL-HW	65.11	6,914 sf	2.25	9,998 sf	2.25 x 6,914/9,998 = 1.56
В	Spray Irrigated Sod	1.65	Mod	5.06	1,512 sf	3.75	9,998 sf	3.75 x 1,512/9,99 = .57
							Total of the C	LWUR = 2.13

CONCEPTUAL LANDSCAPE PLAN STANDARD NOTES

- SQUARE FOOTAGES ARE ESTIMATED. FINAL LANDSCAPE AREA COVERAGE SHALL MEET OR EXCEED COVERAGE REPRESENTED IN THIS DRAWING AND SHALL CONFORM TO SUBSEQUENT SUBMITTAL REQUIREMENTS
- 2. QUANTITIES AND LOCATIONS OF PLANT MATERIALS ARE APPROXIMATED. FINAL QUANTITIES AND LOCATIONS WILL BE REFLECTED ON CONSTRUCTION DOCUMENTS.
- ALL PLANTS ARE TO BE PROPERLY HYDROZONED PER TOWN OF CASTLE ROCK PLANT LIST.
- 4. DISTANCE OF TREES TO UTILITY LINES SHOULD BE A MINIMUM OF 10 FEET.
- PERMANENT IRRIGATION IS REQUIRED FOR ALL LANDSCAPED AREAS GREATER THAN 500 SQUARE FEET, PER SECTION 4.2.3. OF THE LANDSCAPE AND IRRIGATION MANUAL.
- 6. DESIGN MUST ACCOMMODATE THE WATERING RESTRICTIONS AS OUTLINED IN THE TOWN OF CASTLE ROCK WATER USE MANAGEMENT PLAN (WUMP).
- 7. IRRIGATION SYSTEMS ARE TO BE DESIGNED TO OPERATE WITHIN THE TOWN OF CASTLE ROCK WATER USE MANAGEMENT PLAN.
- IRRIGATION SYSTEMS ARE TO BE DESIGNED PER THE TOWN OF CASTLE ROCK LANDSCAPE AND IRRIGATION REGULATIONS SECTION 4.2.3 AND TO CORRELATE WITH THE USE TYPE ON THE



2009 W. Littleton Blvd. #300 Littleton, CO 80120 303.794.4727 ph www.SterlingDesignAssociates.com

PREPARED UNDER THE DIRECT SUPERVISION OF MICHAEL HAAF, COLORADO LANDSCAPE ARCHITECT. REGISTRATION NO. 854 FOR AND ON BEHALF OF STERLING DESIGN ASSOCIATES, LLC

STERLING DESIGN ASSOCIATES, LLC © 2016

TOWN OF CASTLE ROCK - UTILITIES DEPT.

MICHAEL HAAF, REGISTERED LANDSCAPE PROFESSIONAL - DESIGN
REGISTRATION NO. 15-1105 ISSUED 04/14/15 EXPIRES 04/30/18

LANDSCAPE NOTES
PLUM CREEK RIDGE AT CASTLE ROCK
SITE DEVELOPMENT PLAN, AMD. #4
PROJECT NO. SDP17-0020
DATE: MARCH 23, 2018
SHEET 6 OF 9

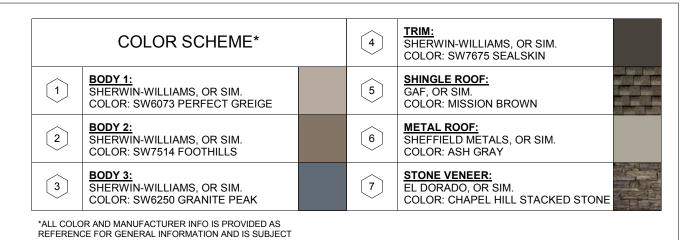
Engineering

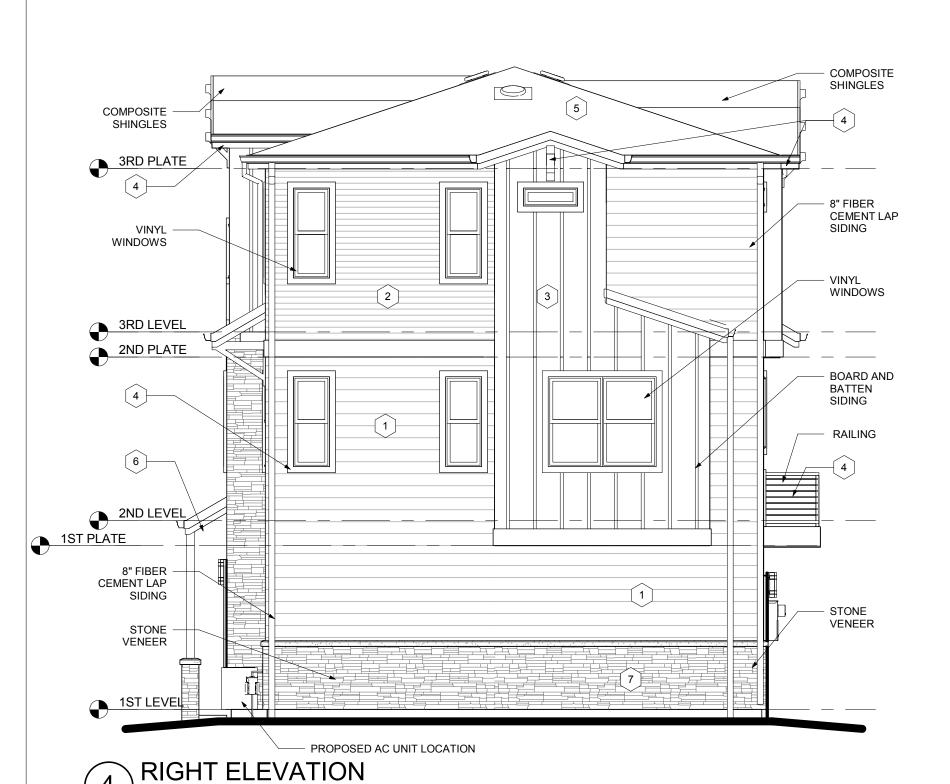
Civil Engineering & Land Surveying

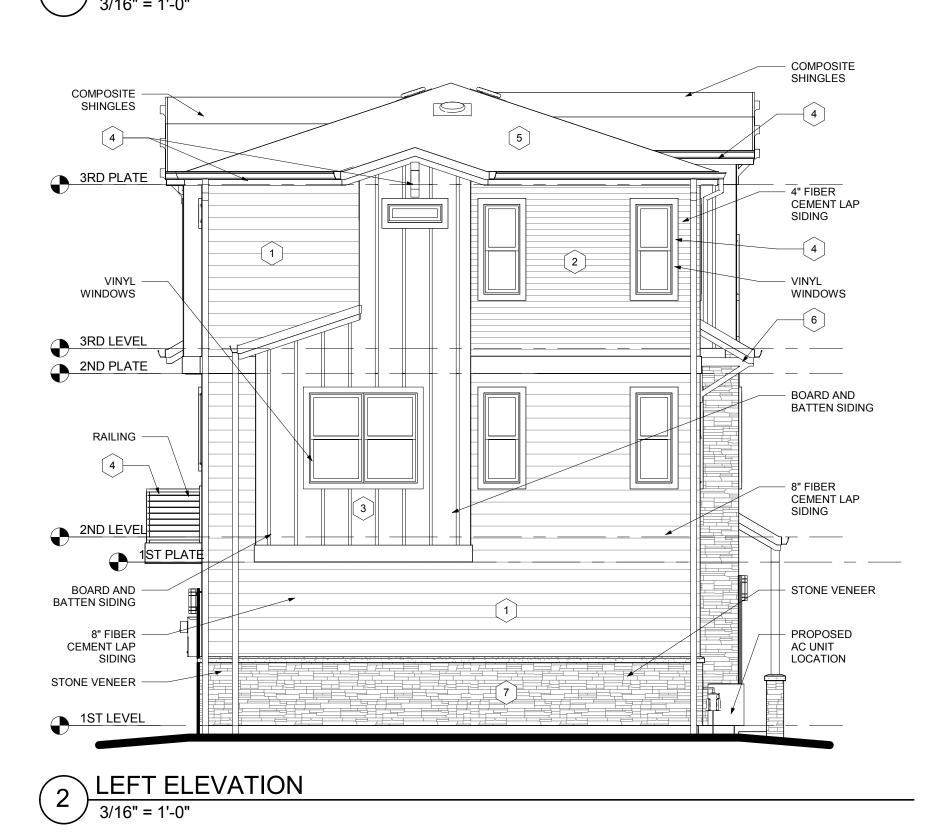
1745 Shea Center Drive, 4th Floor

Highlands Ranch, CO 80129
720-402-6070 / www.vermilionpeak.com

1.15 ACRES LOCATED IN THE NW 1/4, SECTION 13, T. 8 S, R. 67 W, 6TH P.M. TOWN OF CASTLE ROCK, COUNTY OF DOUGLAS, STATE OF COLORADO











1 FRONT ELEVATION
3/16" = 1'-0"

BUILDING ELEVATIONS
PLUM CREEK RIDGE AT CASTLE ROCK
SITE DEVELOPMENT PLAN, AMD. #4
PROJECT NO. SDP17-0020
DATE: FEBRUARY 23, 2018
SHEET 7 OF 9

Vermilion

Peak

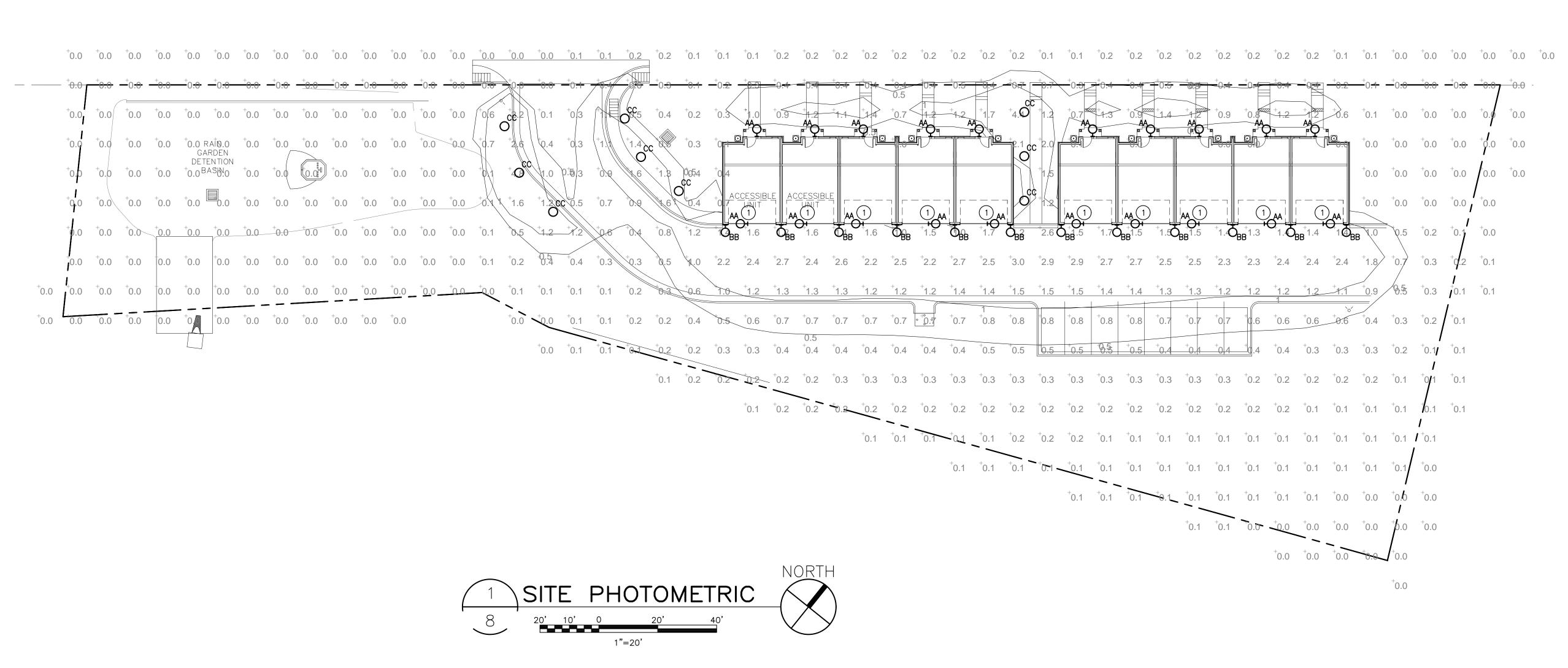
Engineering

Civil Engineering & Land Surveying
1745 Shea Center Drive, 4th Floor
Highlands Ranch, CO 80129
720-402-6070 / www.vermilionpeak.com

www.givenandassociates.com

1.14 ACRES LOCATED IN THE NW 1/4, SECTION 13, T. 8 S, R. 67 W, 6TH P.M. TOWN OF CASTLE ROCK, COUNTY OF DOUGLAS, STATE OF COLORADO

GILBERT STREET



LIGHTING S	STATIST	ICS	LIGHTING STATISTICS								
Description	Avg	Max	Min	Max/Min	Avg/Min						
SITE PHOTOMETRICS	0.4 fc	4.8 fc	0.0 fc	N/A	N/A						

GENERAL LIGHTING PLAN STANDARD NOTES ALL EXTERIOR SITE LIGHTING FIXTURES SHALL BE CONTROLLED BY AN ASTRONOMICAL

- PHOTOMETRIC CALCULATIONS HAVE BEEN DETERMINED USING A LIGHT LOSS FACTOR OF
- SITE LIGHTING DESIGN HAS BEEN COMPLETED TO PRODUCE EVEN ILLUMINATION OF

VALUES SHOWN ARE MAINTAINED HORIZONTAL ILLUMINANCE VALUES MEASURED AT GRADE.

- PARKING AND PAVED AREAS WITH NO GLARE ONTO ADJACENT PROPERTIES.
- THERE WILL BE NO OFF-SITE GLARE ALLOWED.
- THE FOLLOWING LIGHTING TYPES ARE PROHIBITED: FORWARD THROW (TYPE IV DISTRIBUTION, POLEMOUNTED LIGHTS AIMED AT A BUILDING'S FACADE, AND UNSHIELDED WALL PACKS.

DRAWING NOTES:

TIMECLOCK OR PHOTOCELL.

1) FIXTURE MOUNTED ON SIDE WALL OF UNIT BALCONY ABOVE AND SHOWN FOR PHOTOMETRIC IMPACT ONLY.

SITE PHOTOMETRIC PLUM CREEK RIDGE AT CASTLE ROCK SITE DEVELOPMENT PLAN, AMD. #4 PROJECT NO. SDP17-0020 DATE: FEBRUARY 21, 2018

> Engineering Civil Engineering & Land Surveying 1745 Shea Center Drive, 4th Floor Highlands Ranch, CO 80129

720-402-6070 / www.vermilionpeak.com

Peak

ASSOCIATES INC ** ASSOCIATES INC ** ASSOCIATES INC ** ELECTRICAL ENGINEERS

735 S. Xenon Ct. #201
Lakewood, Colorado 80228
Ph: 303.716.1270
Fax: 303.716.1272
www.givenandassociates.com
Project # 17064

LOCATED IN THE NW 1/4, SECTION 13, T. 8 S, R. 67 W, 6TH P.M. TOWN OF CASTLE ROCK, COUNTY OF DOUGLAS, STATE OF COLORADO

			SITE LUMINAIRE SCI	HEDULE	• •			
PLAN	MOUNTING	DESCRIPTION	MANUFACTURER AND	VOLTAGE	NO. OF	LUMENS PER	LAMP	REMARKS
MARK			CATALOG NUMBER		FIXTURES	FIXTURE	TYPE	
AA	WALL MOUNT	UNIT ENTRY	TERON LIGHTING	120/277	20	948	18W LED	6.5' AFG HEIGHT
		WALL SCONCE	GRDW-SAT-L18.0-LE500-WAL-30K					
BB	WALL MOUNT	GARAGE DOOR	TERON LIGHTING	120/277	12	2441	36.5W LED	9' AFG HEIGHT
		WALL SCONCE	GRDW24-SAT-L36.5-LE500-WAL-30K					
CC	BOLLARD	4' BOLLARD	FOCUS INDUSTRIES	120/277	9	300	4W LED	4' BOLLARD
			PL-22-LEDP12V					

